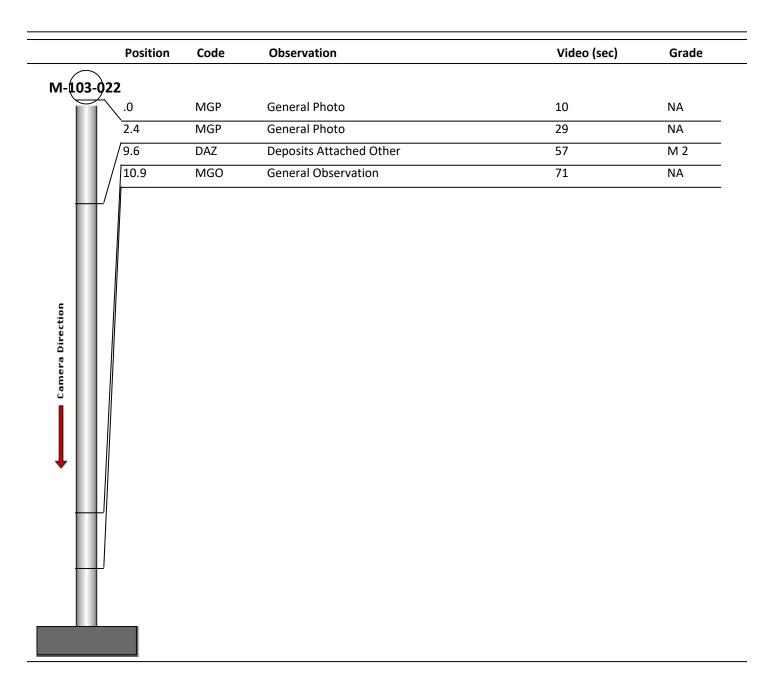

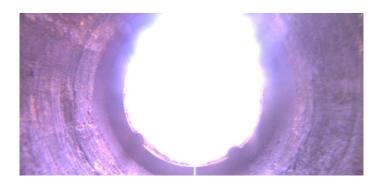
Date:	04/18/2018	Weather:		Coding:	RZMACP
MH#:	M-103-022	Owner:	NA	Len. Surveyed:	12.1
P.O.#:		Surveyor:	John Kuglmaier	Rim to Invert:	13.0
Customer:		Cert. #:	U-1215-07002349	Wall Material:	Concrete (reinforced)
Street:	Missouri St. 350' South of 39th Ave.		Project:	Hobart, IN	
City:	Hobart, IN		GPS Northing:	2890095.135	
Location:			GPS Easting:	2890095.135	
Drain Area:	Northwest		GPS Accuracy:	Sub-Meter	
Cover Shape:	Circular		Evidence of Surcharge:	No	
Cover Size: Comments:	23.0		Potential for Runoff:	None	
O&M Index:	2.00	O&M Quick:	2100	O&M Rating:	2.00
Structural Index:	0.00	Structural Qu	ick: 0000	Structural Rating:	0.00
Overall Index:	2.00	Overall Quick	c: 2100	Overall Rating:	2.00





Code:	MGP
Description:	General Photo
Distance (ft):	.0
Structural Grade:	0
O&M Grade:	0
Clock Start/From:	
Clock To:	
1st Value:	
2nd Value:	
Value Percent:	
Step:	NO
Remarks:	



Code: MGP Description: **General Photo** Distance (ft): 2.4 Structural Grade: 0 0 O&M Grade: Clock Start/From: Clock To: 1st Value: 2nd Value: Value Percent: Step: NO Remarks:

Code:



Description:	Deposits Attached Other	
Distance (ft):	9.6	
Structural Grade:	0	
O&M Grade:	2	
Clock Start/From:	12	
Clock To:	12	
1st Value:		
2nd Value:		
Value Percent:	5.000	
Step:	NO	
Remarks:	Mixed materials	

DAZ



MGO	
General Observation	
10.9	
0	
0	
NO	
Ins. Comp.	