Manhole Inspection Report



Date: 10/05/2022 Weather: Coding: RZMACP

 MH#:
 M-303-016
 Owner:
 NA
 Len. Surveyed:
 7.5

 P.O.#:
 Surveyor:
 Jen Costello
 Rim to Invert:
 8.2

Customer: Cert. #: U-907-5518 Wall Material: Concrete (cast in

place)

Street: Intersection of Ridge Pl. and Ridge R Project: Hobart, IN

City:Hobart, INGPS Northing:2294297.011Location:OtherGPS Easting:2894794.293Drain Area:NorthwestGPS Accuracy:Sub-Meter

Cover Shape: Circular Evidence of Surcharge: No
Cover Size: 24.0 Potential for Runoff: None

Comments:

2.00 2200 4.00 O&M Index: O&M Quick: O&M Rating: 1.00 1800 8.00 Structural Index: Structural Quick: Structural Rating: 1.20 2218 12.00 Overall Index: Overall Quick: Overall Rating:

Wednesday, November 30, 2022

Position	Code	Observation	Video (sec)	Grade
03-016				
.0	MGO	General Observation	10	NA
0.	SRI	Surface Roughness Increased	21	S 1
2.1	MGO	General Observation	39	NA
3.9	IW	Infil Weeper	57	M 2
7.5	DSF	Deposits Settled Fine	76	M 2
7.5	MGO	General Observation	87	NA
7.5	SRI	Surface Roughness Increased	98	S 1



Code: MGO

Description: General Observation

Distance (ft): .0
Structural Grade: 0
O&M Grade: 0
Clock Start/From:
Clock To:
1st Value:
2nd Value:
Value Percent:

Step: NO
Remarks: access mh



Code: SRI

Description: Surface Roughness Increased

Distance (ft): .0
Structural Grade: 1
O&M Grade: 0
Clock Start/From: 12
Clock To: 12

1st Value: 2nd Value: Value Percent:

Step: NO

Remarks:



Code: MGO

Description: General Observation

Distance (ft): 2.1
Structural Grade: 0
O&M Grade: 0
Clock Start/From:

Clock To: 1st Value: 2nd Value: Value Percent:

Step: NO

Remarks: underside of frame



Code: IW

Description: Infil Weeper

Distance (ft):

Structural Grade:

O&M Grade:

Clock Start/From:

3

Clock To:


1st Value:

2nd Value:

Value Percent:

Step: NO

Remarks:



Code: **DSF**


Description: Deposits Settled Fine

Distance (ft): 7.5
Structural Grade: 0
O&M Grade: 2
Clock Start/From: 12
Clock To: 12

1st Value: 2nd Value:

Value Percent: 5.000 Step: NO

Remarks:



Code: MGO

Description: General Observation

Distance (ft): 7.5
Structural Grade: 0


O&M Grade: 0

Clock Start/From:

Clock To: 1st Value: 2nd Value: Value Percent:

Step: NO

Remarks: end of survey



Code: SRI

Description: Surface Roughness Increased

Distance (ft): 7.5
Structural Grade: 1
O&M Grade: 0
Clock Start/From: 12
Clock To: 12
1st Value:
2nd Value:
Value Percent:

Step: NO

Remarks: