## **Manhole Inspection Report**



Date: **04/12/2018** Weather: Coding:

MH#: M-303-073 Owner: NA Len. Surveyed: 6.3
P.O.#: Surveyor: John Kuglmaier Rim to Invert: 7.9

Customer: Cert. #: U-1215-07002349 Wall Material: Concrete

(reinforced)

**RZMACP** 

Street: On Ridgelawn Dr. 189' South of 39th Project: Hobart, IN

City: Hobart, IN GPS Northing: 2895395.47

Location: GPS Easting: **2895395.47** 

Drain Area: Northwest GPS Accuracy: Sub-Meter

Cover Shape: Circular Evidence of Surcharge: Yes

Cover Size: Potential for Runoff: None

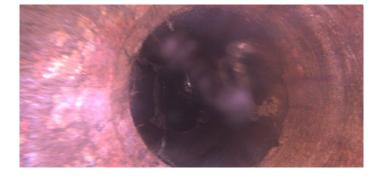
Comments:

1.50 2111 3.00 O&M Index: O&M Quick: O&M Rating: 0.00 0000 0.00 Structural Index: Structural Quick: Structural Rating: 1.50 2111 3.00 Overall Index: Overall Quick: Overall Rating:

Wednesday, May 3, 2023

	Position	Code	Observation	Video (sec)	Grade
M-\$03-07	<b>'3</b>				
	0	MGP	General Photo	10	NA
	\0	RFJ	Roots Fine Joint	22	M 1
-11	1.8	MGP	General Photo	39	NA
-11	2.2	IS	Infil Stain	54	NA
ш.	3.9	DSF	Deposits Settled Fine	69	M 2
	5.4	MGO	General Observation	83	NA
Camera Direction					


Code:



Description: **General Photo** Distance (ft): .0 Structural Grade: 0 O&M Grade: 0 Clock Start/From: Clock To: 1st Value: 2nd Value: Value Percent: Step: NO Remarks:

MGP

Wednesday, May 3, 2023 2



Code: RFJ


Description: Roots Fine Joint

Distance (ft): .0
Structural Grade: 0
O&M Grade: 1
Clock Start/From: 8
Clock To: 11
1st Value:

2nd Value: Value Percent:

Step: NO

Remarks:



Code: MGP

Description: General Photo

Distance (ft): 1.8
Structural Grade: 0
O&M Grade: 0
Clock Start/From:
Clock To:
1st Value:
2nd Value:
Value Percent:

Step: NO

Remarks:



Code: IS

Description: Infil Stain

Distance (ft):

Structural Grade:

O&M Grade:

Clock Start/From:

Clock To:

1st Value:

2nd Value:

Value Percent:

Step: NO

Remarks:



Code: **DSF** 

Description: Deposits Settled Fine

Distance (ft): 3.9
Structural Grade: 0
O&M Grade: 2
Clock Start/From: 12
Clock To: 12
1st Value:

2nd Value:

Value Percent: 5.000 Step: NO

Remarks:



Code: MGO

Description: General Observation

Distance (ft): 5.4
Structural Grade: 0

O&M Grade: 0

Clock Start/From:

Clock To: 1st Value: 2nd Value: Value Percent:

Step: NO

Remarks: Ins. Comp.