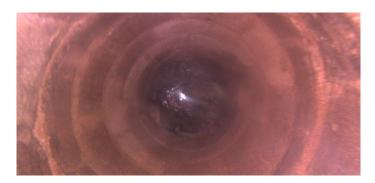

Date:	04/10/2018	Weather:		Coding:	RZMACP
MH#:	M-404-024	Owner:	NA	Len. Surveyed:	4.8
P.O.#:		Surveyor:	John Kuglmaier	Rim to Invert:	5.8
Customer:		Cert. #:	U-1215-07002349	Wall Material:	Concrete (reinforced)
Street:	166' East of Wabash St. 41st Ave.		Project:	Hobart, IN	
City:	Hobart, IN		GPS Northing:	2899217.767	
Location:			GPS Easting:	2899217.767	
Drain Area:	Northwest		GPS Accuracy:	Sub-Meter	
Cover Shape:	Circular		Evidence of Surcharge:	Νο	
Cover Size: Comments:	23.0		Potential for Runoff:	None	
O&M Index:	2.00	O&M Quick:	2100	O&M Rating:	2.00
Structural Index:	0.00	Structural Qu	lick: 0000	Structural Rating:	0.00
Overall Index:	2.00	Overall Quick	c: <b>2100</b>	Overall Rating:	2.00

Position	Code	Observation	Video (sec)	Grade
-404-024				
0.	MGP	General Photo	10	NA
2.2	MGP	General Photo	28	NA
2.9	IS	Infil Stain	43	NA
2.9	DAZ	Deposits Attached Other	55	M 2
4.1	MGO	General Observation	69	NA



Code: Description:	MGP General Photo
Distance (ft):	.0
Structural Grade:	0
O&M Grade:	0
Clock Start/From:	
Clock To:	
1st Value:	
2nd Value:	
Value Percent:	
Step:	NO
Remarks:	

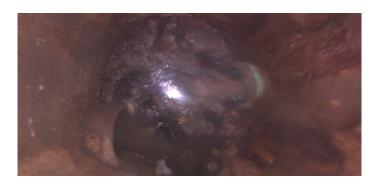
\_\_\_\_



Code:	MGP
Description:	<b>General Photo</b>
Distance (ft):	2.2
Structural Grade:	0
O&M Grade:	0
Clock Start/From:	
Clock To:	
1st Value:	
2nd Value:	
Value Percent:	
Step:	NO
Remarks:	
	Description: Distance (ft): Structural Grade: O&M Grade: Clock Start/From: Clock To: 1st Value: 2nd Value: Value Percent: Step:



Code: Description:	IS Infil Stain
Distance (ft): Structural Grade: O&M Grade: Clock Start/From: Clock To: 1st Value: 2nd Value: Value Percent: Sten:	2.9 0 2 NO
Step: Remarks:	



DAZ
Deposits Attached Other
2.9
0
2
12
12
10.000
NO
Mixed materials



Code: Description: MGO General Observation

Distance (ft):	4.1	
Structural Grade:	0	
O&M Grade:	0	
Clock Start/From:		
Clock To:		
1st Value:		
2nd Value:		
Value Percent:		
Step:	NO	
Remarks:	Ins. Comp.	