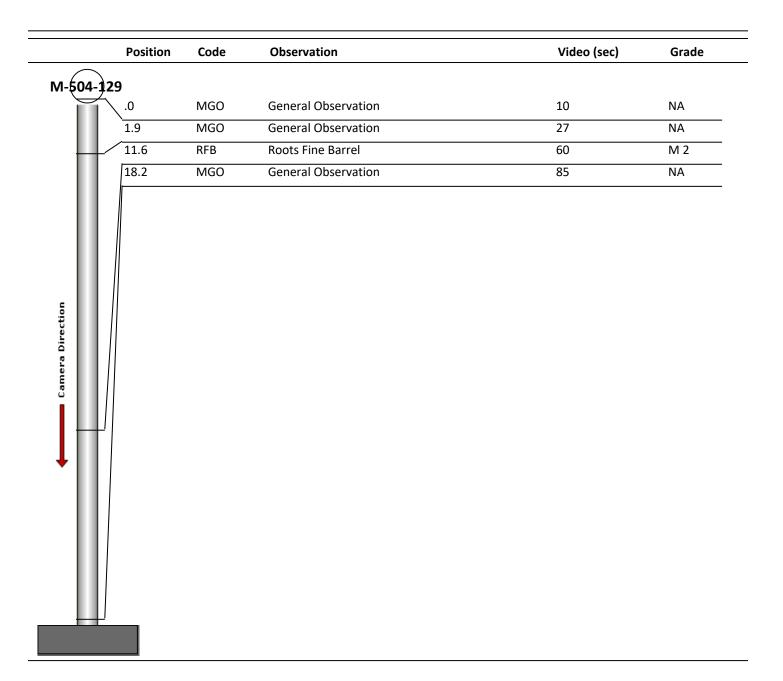


Date:	05/16/2018	Weather:		Coding:	RZMACP
MH#:	M-504-129	Owner:	NA	Len. Surveyed:	18.2
P.O.#:		Surveyor:	Jen Costello	Rim to Invert:	20.2
Customer:		Cert. #:	U-907-5518	Wall Material:	Concrete (reinforced)
Street:	Ridge Rd. 150' West of Virginia St.		Project:	Hobart, IN	
City:	Hobart, IN		GPS Northing:	41.53992844	
Location:			GPS Easting:	-87.27238464	
Drain Area:	Northwest		GPS Accuracy:	Nearest Meter	
Cover Shape:	Circular		Evidence of Surcharge:	No	
Cover Size: Comments:	22.5		Potential for Runoff:	None	
O&M Index:	2.00	O&M Quick:	2100	O&M Rating:	2.00
Structural Index:	0.00	Structural Qu	ick: 0000	Structural Rating:	0.00
Overall Index:	2.00	Overall Quick	c: 2100	Overall Rating:	2.00





Code: Description:	MGO General Observation
Distance (ft):	.0
Structural Grade:	0
O&M Grade:	0
Clock Start/From:	
Clock To:	
1st Value:	
2nd Value:	
Value Percent:	
Step:	NO
Remarks:	ACCESS MH



Code:MGODescription:General Observation

Distance (ft):	1.9
Structural Grade:	0
O&M Grade:	0
Clock Start/From:	
Clock To:	
1st Value:	
2nd Value:	
Value Percent:	
Step:	NO
Remarks:	UNDERSIDE OF FRAME

RFB



Description:	Roots Fine Barrel
Distance (ft):	11.6
Structural Grade:	0
O&M Grade:	2
Clock Start/From:	9
Clock To:	
1st Value:	
2nd Value:	
Value Percent:	
Step:	YES
Remarks:	

Code:



Code:	MGO
Description:	General Observation
Distance (ft):	18.2
Structural Grade:	0
O&M Grade:	0
Clock Start/From:	
Clock To:	
1st Value:	
2nd Value:	
Value Percent:	
Step:	NO
Remarks:	END SURVEY