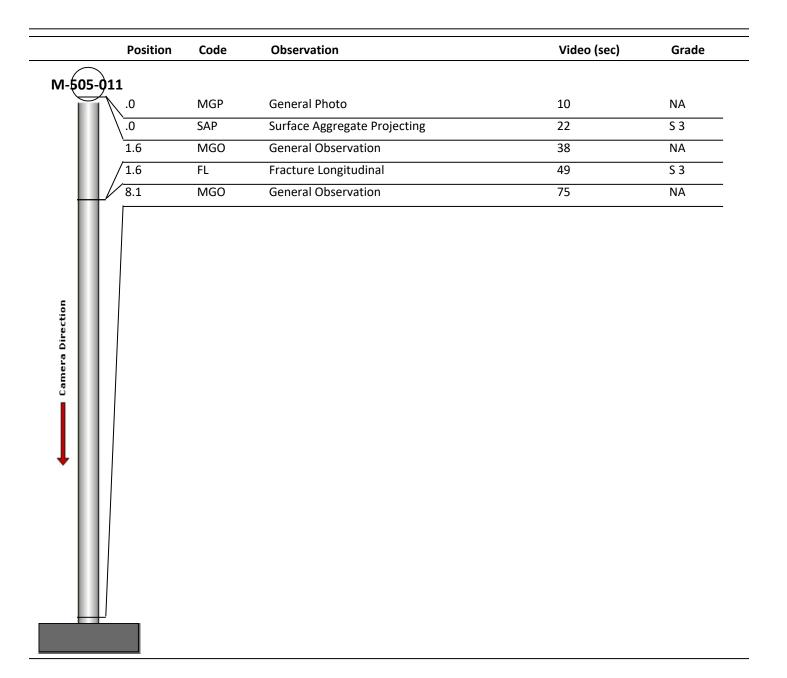

Manhole Inspection Report

| Date: | 04/30/2018 | Weather: | | Coding: | RZMACP |
|-------------------|---------------------|-------------------|------------------------|--------------------|--------|
| MH#: | M-505-011 | Owner: | NA | Len. Surveyed: | |
| P.O.#: | | Surveyor: | Jen Costello | Rim to Invert: | 8.2 |
| Customer: | | Cert. #: | U-907-5518 | Wall Material: | Brick |
| Street: | Intersection of Che | erry Ln. and Lake | Project: | Hobart, IN | |
| City: | Hobart, IN | | GPS Northing: | 2900701.117 | |
| Location: | | | GPS Easting: | 2900701.117 | |
| Drain Area: | West | | GPS Accuracy: | Sub-Meter | |
| Cover Shape: | Circular | | Evidence of Surcharge: | No | |
| Cover Size: | 22.5 | | Potential for Runoff: | None | |
| Comments: | | | | | |
| O&M Index: | 0.00 | O&M Quick: | 0000 | O&M Rating: | 0.00 |
| Structural Index: | 3.00 | Structural Qui | ck: 3200 | Structural Rating: | 6.00 |
| Overall Index: | 3.00 | Overall Quick: | 3200 | Overall Rating: | 6.00 |

RedZone





| MGP | |
|----------------------|--|
| General Photo | |
| | |
| 0 | |
| .0 | |
| 0 | |
| 0 | |
| | |
| | |
| | |
| | |
| | |
| NO | |
| ACCESS MH | |
| | |




Code:SAPDescription:Surface Aggregate Projecting

| Distance (ft): | .0 |
|-------------------|----|
| Structural Grade: | 3 |
| O&M Grade: | 0 |
| Clock Start/From: | 12 |
| Clock To: | 12 |
| 1st Value: | |
| 2nd Value: | |
| Value Percent: | |
| Step: | NO |
| Remarks: | |



| Code: Description: | MGO General Observation |
|---|----------------------------|
| Distance (ft): Structural Grade: O&M Grade: Clock Start/From: Clock To: 1st Value: 2nd Value: | 1.6 0 0 |
| Value Percent: Step: Remarks: | NO UNDERSIDE OF FRAME |



| Code: Description: | FL Fracture Longitudinal |
|-----------------------|-----------------------------|
| Distance (ft): | 1.6 |
| Structural Grade: | 3 |
| O&M Grade: | 0 |
| Clock Start/From: | 2 |
| Clock To: | |
| 1st Value: | |
| 2nd Value: | |
| Value Percent: | |
| Step: | NO |
| Remarks: | |



Code:MGODescription:General Observation

| Distance (ft): | 8.1 | | |
|-------------------|------------|--|--|
| Structural Grade: | 0 | | |
| O&M Grade: | 0 | | |
| Clock Start/From: | | | |
| Clock To: | | | |
| 1st Value: | | | |
| 2nd Value: | | | |
| Value Percent: | | | |
| Step: | NO | | |
| Remarks: | END SURVEY | | |
| | | | |