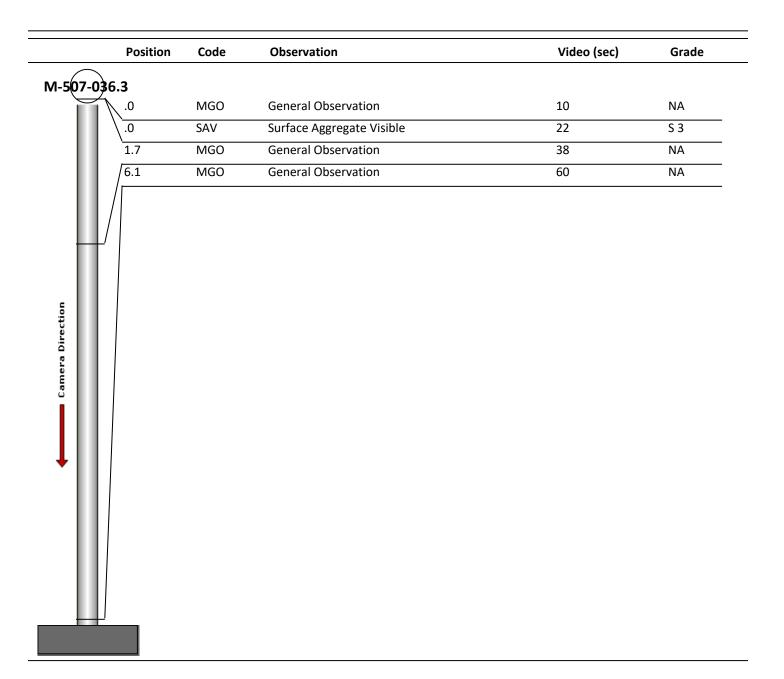


Date:	04/26/2018	Weather:		Coding:	RZMACP
MH#:	M-507-036.3	Owner:	NA	Len. Surveyed:	6.1
P.O.#:		Surveyor:	Jen Costello	Rim to Invert:	6.7
Customer:		Cert. #:	U-907-5518	Wall Material:	Concrete (reinforced)
Street:	South of 10th St. 52	23' West of Virgin	Project:	Hobart, IN	
City:	Hobart, IN		GPS Northing:	2900858.928	
Location:			GPS Easting:	2900858.928	
Drain Area:	Southwest		GPS Accuracy:	Sub-Meter	
Cover Shape:	Circular		Evidence of Surcharge:	No	
Cover Size: Comments:	22.5		Potential for Runoff:	None	
O&M Index:	0.00	O&M Quick:	0000	O&M Rating:	0.00
Structural Index:	3.00	Structural Qu	ick: 3100	Structural Rating:	3.00
Overall Index:	3.00	Overall Quick	:: <b>3100</b>	Overall Rating:	3.00






Code: Description:	MGO General Observation
Distance (ft):	.0
Structural Grade:	0
O&M Grade:	0
Clock Start/From:	
Clock To:	
1st Value:	
2nd Value:	
Value Percent:	
Step:	NO
Remarks:	ACCESS MH



Code:	SAV
Description:	Surface Aggregate Visible

Distance (ft):	.0	
Structural Grade:	3	
O&M Grade:	0	
Clock Start/From:	12	
Clock To:	12	
1st Value:		
2nd Value:		
Value Percent:		
Step:	NO	
Remarks:		



Code: Description:	MGO General Observation
Distance (ft): Structural Grade: O&M Grade: Clock Start/From: Clock To: 1st Value: 2nd Value: Value Percent: Step: Remarks:	1.7 0 0 NO UNDERSIDE OF FRAME



Code: Description:	MGO General Observation
Distance (ft):	6.1
Structural Grade:	0
O&M Grade:	0
Clock Start/From:	
Clock To:	
1st Value:	
2nd Value:	
Value Percent:	
Step:	NO
Remarks:	END SURVEY