## **Manhole Inspection Report**



Date: 05/04/2018 Weather: Coding: RZMACP

 MH#:
 M-705-085
 Owner:
 NA
 Len. Surveyed:
 9.3

 P.O.#:
 Surveyor:
 Jen Costello
 Rim to Invert:
 9.2

Customer: Cert. #: U-907-5518 Wall Material: Vitrified Clay

Street: New St. Between 3rd St. and 4th St. Project: Hobart, IN
City: Hobart, IN GPS Northing: 2906670.752

Location: GPS Easting: **2906670.752** 

Drain Area: South GPS Accuracy: Sub-Meter


Cover Shape: Circular Evidence of Surcharge: No
Cover Size: Potential for Runoff: None

Comments:

2100 2.00 2.00 O&M Index: O&M Quick: O&M Rating: 5.00 5.00 5100 Structural Quick: Structural Index: Structural Rating: 5121 7.00 Overall Index: 3.50 Overall Quick: Overall Rating:


8	0 E	3	General Photo Broken	10 21	NA S 5
2	0 E	3	Broken		
$\frac{1}{8}$	2.7 N			21	СГ
8		MGO			35
	3.2		General Observation	40	NA
			Obstacle Rocks	65	M 2
	).3 N	MGO	General Observation	78	NA
Camera Direction					

Code:



Description:	General Photo
	_
Distance (ft):	.0
Structural Grade:	0
O&M Grade:	0
Clock Start/From:	
Clock To:	
1st Value:	
2nd Value:	
Value Percent:	
Step:	NO
Remarks:	access MH

MGP



Code: B
Description: Broken

Distance (ft): .0
Structural Grade: 5
O&M Grade: 0
Clock Start/From: 12
Clock To: 12

1st Value: 2nd Value: Value Percent:

Step: NO

Remarks:



Code: MGO

Description: General Observation

Distance (ft): 2.7
Structural Grade: 0
O&M Grade: 0
Clock Start/From:
Clock To:

1st Value: 2nd Value: Value Percent:

Step: NO

Remarks: UNDERSIDE OF FRAME



Code: OBR


Description: Obstacle Rocks

Distance (ft): 8.2
Structural Grade: 0
O&M Grade: 2
Clock Start/From: 12
Clock To: 12
1st Value:

2nd Value:

Value Percent: 10.000
Step: NO

Remarks:



Code: MGO

Description: General Observation

Distance (ft): 9.3
Structural Grade: 0

O&M Grade: 0

Clock Start/From:

Clock To: 1st Value: 2nd Value: Value Percent:

Step: NO

Remarks: END SURVEY