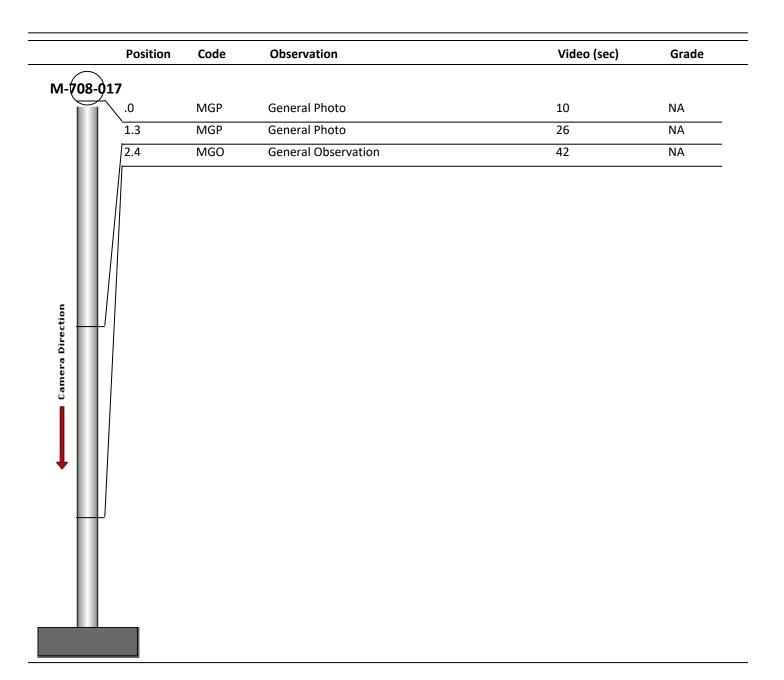

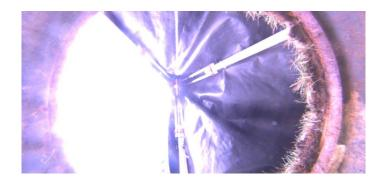
Date:	04/09/2018	Weather:		Coding:	RZMACP
MH#:	M-708-017	Owner:	NA	Len. Surveyed:	3.0
P.O.#:		Surveyor:	John Kuglmaier	Rim to Invert:	3.6
Customer:		Cert. #:	U-1215-07002349	Wall Material:	Concrete (reinforced)
Street:	Hidden Oak Trail. 248	West of Woo	Project:	Hobart, IN	
City:	Hobart, IN		GPS Northing:	2906779.894	
Location:			GPS Easting:	2906779.894	
Drain Area:	Southwest		GPS Accuracy:	Sub-Meter	
Cover Shape:	Circular		Evidence of Surcharge:	No	
Cover Size: Comments:	22.5		Potential for Runoff:	None	
O&M Index:	0.00	O&M Quick:	0000	O&M Rating:	0.00
Structural Index:	0.00	Structural Qu	uick: 0000	Structural Rating:	0.00
Overall Index:	0.00	Overall Quicl	k: 0000	Overall Rating:	0.00





Code:	MGP	
Description:	<b>General Photo</b>	
	_	
Distance (ft):	.0	
Structural Grade:	0	
O&M Grade:	0	
Clock Start/From:		
Clock To:		
1st Value:		
2nd Value:		
Value Percent:		
Step:	NO	
Remarks:		



Code:MGPDescription:General Photo

Distance (ft):	1.3		
Structural Grade:	0		
O&M Grade:	0		
Clock Start/From:			
Clock To:			
1st Value:			
2nd Value:			
Value Percent:			
Step:	NO		
Remarks:			



Code:	MGO	
Description:	General Observation	
Distance (ft):	2.4	
Structural Grade:	0	
O&M Grade:	0	
Clock Start/From:		
Clock To:		
1st Value:		
2nd Value:		
Value Percent:		
Step:	NO	
Remarks:	Ins. Comp.	