## **Manhole Inspection Report**



Date: 03/21/2018 Weather: Coding: RZMACP

MH#: M-802-024 Owner: NA Len. Surveyed: 2.1
P.O.#: Surveyor: John Kuglmaier Rim to Invert: 3.0

Customer: Cert. #: U-1215-07002349 Wall Material: Concrete

(reinforced)

Street: 177' North of Hwy 6. 97' West of No Project: Hobart, IN

City: Hobart, IN GPS Northing: 0.0 Location: GPS Easting: 0.0

Drain Area: Northeast GPS Accuracy: Nearest Meter


Cover Shape: Circular Evidence of Surcharge: No
Cover Size: 23.0 Potential for Runoff: None

Comments:

2.00 2300 6.00 O&M Index: O&M Quick: O&M Rating: 0.00 0000 0.00 Structural Index: Structural Quick: Structural Rating: 2.00 2300 6.00 Overall Index: Overall Quick: Overall Rating:

Wednesday, May 3, 2023

, i	Position	Code	Observation	Video (sec)	Grade
-802-024					
	0	MGP	General Photo	10	NA
. \ .	0	DAGS	Deposits Attached Grease	22	M 2
	9	DSF	Deposits Settled Fine	35	M 2
1	L. <b>4</b>	MGO	General Observation	47	NA
1	l.5	DAGS	Deposits Attached Grease	60	M 2
	L.7	MSA	Abandoned Survey	72	NA




Description: **General Photo** Distance (ft): .0 Structural Grade: 0 O&M Grade: 0 Clock Start/From: Clock To: 1st Value: 2nd Value: Value Percent: NO Step: Remarks:

MGP

Wednesday, May 3, 2023 2

Code:



Code: DAGS


Description: Deposits Attached Grease

Distance (ft): .0
Structural Grade: 0
O&M Grade: 2
Clock Start/From: 12
Clock To: 12
1st Value:

Value Percent: 5.000 Step: NO

Remarks:

2nd Value:



Code: **DSF** 

Description: Deposits Settled Fine


Distance (ft): .9
Structural Grade: 0
O&M Grade: 2
Clock Start/From: 12
Clock To: 12
1st Value:
2nd Value:

Value Percent: 5.000 Step: NO

Remarks:

Code: MGO

Description: General Observation



Distance (ft): 1.4

Structural Grade: **0**O&M Grade: **0** 


Clock Start/From:

Clock To: 1st Value: 2nd Value: Value Percent:

Step: NO

Remarks: Tee connection

Wednesday, May 3, 2023



Code: DAGS

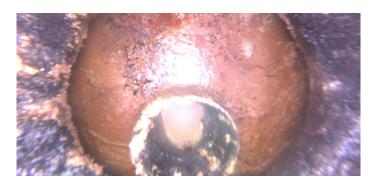
Description: Deposits Attached Grease

Distance (ft): 1.5
Structural Grade: 0
O&M Grade: 2
Clock Start/From: 12
Clock To: 12

1st Value: 2nd Value:

Value Percent: 5.000 Step: NO

Remarks:



Code: MSA

Description: Abandoned Survey

Distance (ft): 1.7
Structural Grade: 0

O&M Grade: 0

Clock Start/From:

Clock To: 1st Value: 2nd Value: Value Percent:

Step: NO

Remarks: MH not fully open