## **Manhole Inspection Report**



Date: 03/27/2018 Weather: Coding: RZMACP

 MH#:
 M-803-016
 Owner:
 NA
 Len. Surveyed:
 7.2

 P.O.#:
 Surveyor:
 John Kuglmaier
 Rim to Invert:
 9.0

Customer: Cert. #: U-1215-07002349 Wall Material: Concrete

(reinforced)

Street: 414' North of North St. 166' East of L Project: Hobart, IN

City: Hobart, IN GPS Northing: 0.0 Location: GPS Easting: 0.0

Drain Area: Northeast GPS Accuracy: Nearest Meter

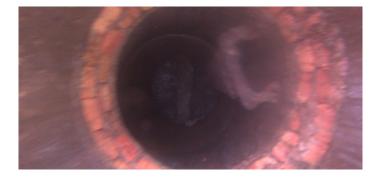
Cover Shape: Circular Evidence of Surcharge: Yes
Cover Size: 23.0 Potential for Runoff: None

Comments:

O&M Index:	2.00	O&M Quick:	2100	O&M Rating:	2.00
Structural Index:	0.00	Structural Quick:	0000	Structural Rating:	0.00
Overall Index:	2.00	Overall Quick:	2100	Overall Rating:	2.00

Wednesday, May 3, 2023

P	osition	Code	Observation	Video (sec)	Grade
1-803-016					
٥. 🗡	)	MGP	General Photo	10	NA
1	.8	MGP	General Photo	27	NA
5.	.2	DSF	Deposits Settled Fine	48	M 2
5	.9	MGO	General Observation	61	NA
- 11					
Camera Direction					
e l					
Ĭ					
3					
- 11					
- 11					
- 11					
- 11					




Description:	<b>General Photo</b>		
Distance (ft):	.0		
Structural Grade:	0		
O&M Grade:	0		
Clock Start/From:			
Clock To:			
1st Value:			
2nd Value:			
Value Percent:			
Step:	NO		
Remarks:			

MGP

Wednesday, May 3, 2023

Code:



Code: MGP

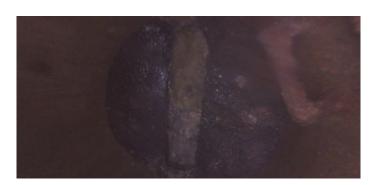
Description: General Photo

Distance (ft): 1.8
Structural Grade: 0
O&M Grade: 0
Clock Start/From:

Clock To: 1st Value: 2nd Value: Value Percent:

Step: NO

Remarks:



Code: **DSF** 

Description: Deposits Settled Fine

Distance (ft): 5.2
Structural Grade: 0
O&M Grade: 2
Clock Start/From: 12
Clock To: 12

1st Value: 2nd Value:

Value Percent: 10.000 Step: NO

Remarks:



Description: General Observation



Distance (ft): 5.9
Structural Grade: 0

O&M Grade: 0

Clock Start/From:

Clock To: 1st Value: 2nd Value: Value Percent:

Step: NO

Remarks: Ins. Comp.

Wednesday, May 3, 2023 3