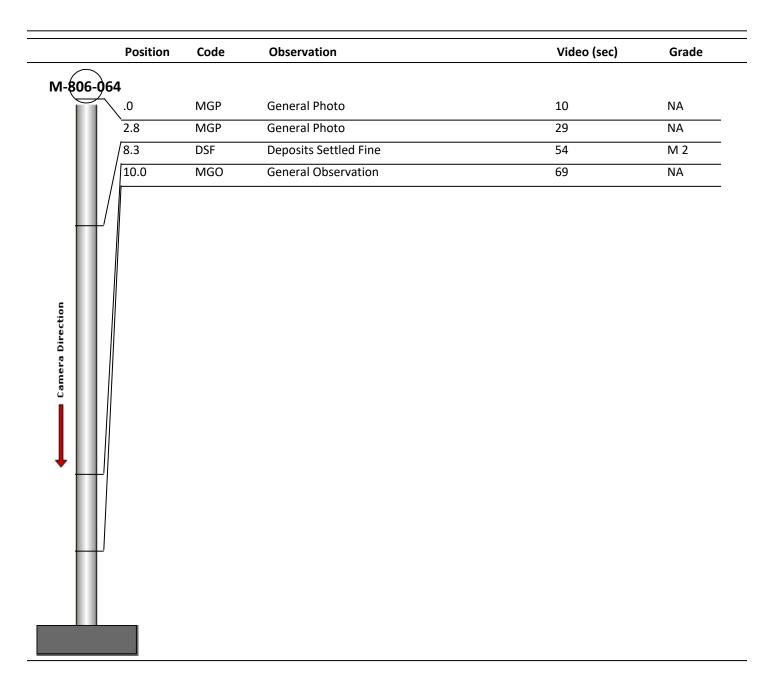


Date:	04/24/2018	Weather:		Coding:	RZMACP
MH#:	M-806-064	Owner:	NA	Len. Surveyed:	11.5
P.O.#:		Surveyor:	John Kuglmaier	Rim to Invert:	11.1
Customer:	8.7	Cert. #:	U-1215-07002349	Wall Material:	Concrete (reinforced)
Street:	On the North Side of 10th St. 74' Eas Project: Hobart, IN				
City:	Hobart, IN	C	GPS Northing:	0.0	
Location:		C	GPS Easting:	0.0	
Drain Area:	Southeast	C	GPS Accuracy:	Nearest Meter	
Cover Shape:	Circular	E	Evidence of Surcharge:	No	
Cover Size: Comments:	22.5	F	Potential for Runoff:	None	
O&M Index:	2.00	O&M Quick:	2100	O&M Rating:	2.00
Structural Index:	0.00	Structural Quic	ck: 0000	Structural Rating:	0.00
Overall Index:	2.00	Overall Quick:	2100	Overall Rating:	2.00





Code:	MGP	
Description:	<b>General Photo</b>	
	-	
Distance (ft):	.0	
Structural Grade:	0	
O&M Grade:	0	
Clock Start/From:		
Clock To:		
1st Value:		
2nd Value:		
Value Percent:		
Step:	NO	
Remarks:		



Code: MGP Description: **General Photo** Distance (ft): 2.8 Structural Grade: 0 O&M Grade: 0 Clock Start/From: Clock To: 1st Value: 2nd Value: Value Percent: Step: NO Remarks:

Code:



Description:	Deposits Settled Fine
Distance (ft): Structural Grade: O&M Grade: Clock Start/From: Clock To:	8.3 0 2 6 12
1st Value: 2nd Value: Value Percent: Step: Remarks:	5.000 NO

DSF



Code: Description:	MGO General Observation
Distance (ft):	10.0
Structural Grade:	0
O&M Grade:	0
Clock Start/From:	
Clock To:	
1st Value:	
2nd Value:	
Value Percent:	
Step:	NO
Remarks:	Ins. Comp.