Manhole Inspection Report



Date: 03/20/2018 Weather:

M-903-042 MH#: Owner: NA Len. Surveyed: 4.6 P.O.#: John Kuglmaier 5.8 Surveyor: Rim to Invert:

U-1215-07002349 Concrete Customer: Cert. #: Wall Material:

(reinforced)

2.00

RZMACP

Street: City:

38th Pl. 547' West of Shelby Pl.

2.00

Project: Hobart, IN **GPS Northing:** 2910661.237

Hobart, IN Location:

GPS Easting: 2910661.237

Drain Area: Northeast

23.0

GPS Accuracy: Sub-Meter

Cover Shape: Circular Evidence of Surcharge: No

2100

Potential for Runoff:

Cover Size: Comments:

O&M Index:

Structural Index:

Overall Index:

2.00 O&M Quick: 0.00

Structural Quick: Overall Quick:

2100 O&M Rating: 0000

None

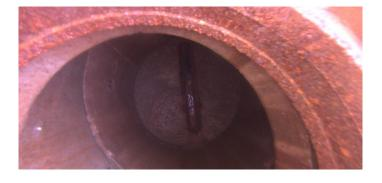
0.00 Structural Rating: 2.00 Overall Rating:

Coding:

Wednesday, May 3, 2023 1

	Position	Code	Observation	Video (sec)	Grade
M-903-042	2				
	.0	MGP	General Photo	10	NA
- 11	1.7	DSF	Deposits Settled Fine	25	M 2
- 11	2.6	MGP	General Photo	40	NA
- 11	3.8	MGO	General Observation	56	NA
Camera Direction					

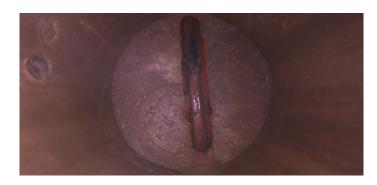
Code:



Description:	General Photo
Distance (ft):	.0
Structural Grade: O&M Grade:	0
Clock Start/From:	
Clock To:	
1st Value:	
2nd Value:	
Value Percent:	
Step:	NO
Remarks:	

MGP

Wednesday, May 3, 2023



Code: DSF


Description: Deposits Settled Fine

Distance (ft): 1.7
Structural Grade: 0
O&M Grade: 2
Clock Start/From: 12
Clock To: 12
1st Value:

2nd Value:

Value Percent: 5.000 Step: NO

Remarks:



Code: MGP

Description: General Photo

Distance (ft): 2.6
Structural Grade: 0
O&M Grade: 0
Clock Start/From:
Clock To:
1st Value:

Step: NO

Remarks:

2nd Value: Value Percent:



Code: MGO

Description: General Observation

Distance (ft): 3.8
Structural Grade: 0
O&M Grade: 0
Clock Start/From:
Clock To:
1st Value:

2nd Value: Value Percent:

Step: NO

Remarks: Ins. Comp.

Wednesday, May 3, 2023 3