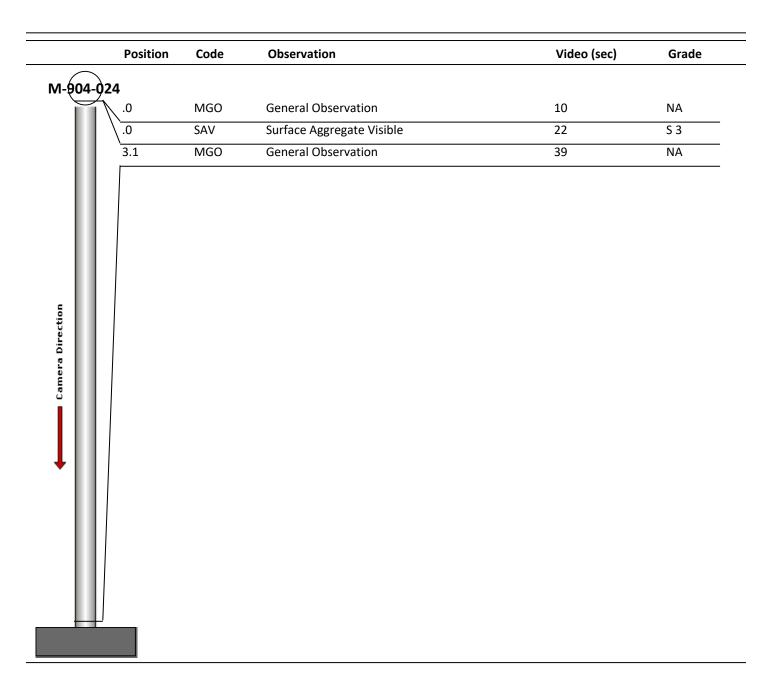


Date:	05/09/2018	Weather:		Coding:	RZMACP
MH#:	M-904-024	Owner:	NA	Len. Surveyed:	3.1
P.O.#:		Surveyor:	Jen Costello	Rim to Invert:	2.9
Customer:		Cert. #:	U-907-5518	Wall Material:	Concrete (reinforced)
Street:	Cleveland Ave. 198	' East of Clevelan	Project:	Hobart, IN	
City:	Hobart, IN		GPS Northing:	41.53136063	
Location:			GPS Easting:	-87.2362442	
Drain Area:	Northeast		GPS Accuracy:	Nearest Meter	
Cover Shape:	Circular		Evidence of Surcharge:	No	
Cover Size: Comments:	22.5		Potential for Runoff:	None	
O&M Index:	0.00	O&M Quick:	0000	O&M Rating:	0.00
Structural Index:	3.00	Structural Qui	ck: 3100	Structural Rating:	3.00
Overall Index:	3.00	Overall Quick	: <b>3100</b>	Overall Rating:	3.00





Code: Description:	MGO General Observation
Distance (ft):	.0
Structural Grade:	0
O&M Grade:	0
Clock Start/From:	
Clock To:	
1st Value:	
2nd Value:	
Value Percent:	
Step:	NO
Remarks:	ACCESS MH



Code:SAVDescription:Surface Aggregate Visible

Distance (ft):	.0
Structural Grade:	3
O&M Grade:	0
Clock Start/From:	12
Clock To:	12
1st Value:	
2nd Value:	
Value Percent:	
Step:	NO
Remarks:	



Code: Description:	MGO General Observation
Distance (ft):	3.1
Structural Grade:	0
O&M Grade:	0
Clock Start/From:	
Clock To:	
1st Value:	
2nd Value:	
Value Percent:	
Step:	NO
Remarks:	END SURVEY