## **Profile/Photo Observation Report**



Date: 08/09/2022 Weather: **PACP 7.0** Coding: Pipe Length (ft): 50.0 Owner: **City of Hobart** Pre Clean: No Pre-Cleaning P.O.#: YES502259 S. Bucklin PSR: M-505-011.1-M-505-11 Surveyor: Customer: **City of Hobart** Clean Date: Shape: **Lake George Drive** Flow Control: **Not Controlled** Street: City: Hobart, IN Year Renewed: Local rural streets with light traffic, t Tape/Media #: Location: Purpose: **Routine Assessment** Dia/Height: 15" Use: **Sanitary Sewage Pipe** Material: **VCP** Drain Area: Lining: None Category: NA Comment: **Location Details:** Direction of Survey: Upstream Total Length Surveyed (ft): US MH: M-505-011.1 DS MH: M-505-11 39.2

2.27 5131 25.00 O&M Index: O&M Quick: O&M Rating: 0.00 0000 0.00 Structural Rating: Structural Index: Structural Quick: 2.27 5131 25.00 Overall Quick: Overall Rating: Overall Index:

Position	Code	Observation	Video (sec)	Grade
505-11				
.0	AMH	Manhole	1	NA
0.	MWL	Miscellaneous Water Level	54	NA
0.	DSF(S01)	Deposits Settled Fine	61	M 2
27.0	RFJ	Roots Fine Joint	203	M 1
36.5	DSF(F01)	Deposits Settled Fine	261	M 2
36.5	DSF	Deposits Settled Fine	276	M 5
38.1	DAE	Deposits Attached Encrustation	430	M 2
38.1	TBD	Tap Break-in/Hammer Defective	443	M 3
39.2	MSA	Miscellaneous Survey Abandoned	612	NA

Code:



Distance (ft): Structural Grade: O&M Grade:	.0 0 0
Clock Start/From: Clock To: 1st Value:	
2nd Value: Value Percent: Continuous Index: Within 8" of Joint: Remarks:	NO M-505-11

AMH



Code: MWL

Description: Miscellaneous Water Level

Distance (ft): .0
Structural Grade: 0
O&M Grade: 0

Clock Start/From:

Clock To: 1st Value: 2nd Value:

Value Percent:

Continuous Index:

Within 8" of Joint:

Remarks:

5.000

NO



Code: **DSF** 

Description: Deposits Settled Fine

Distance (ft): .0
Structural Grade: 0
O&M Grade: 2
Clock Start/From: 5
Clock To: 7
1st Value:

2nd Value:

Value Percent: 5.000
Continuous Index: S01
Within 8" of Joint: YES

Remarks:



Code: RFJ

Description: **Roots Fine Joint** 


Distance (ft): 27.0 Structural Grade: 0 O&M Grade: 1 Clock Start/From: 9 Clock To: 11

1st Value: 2nd Value: Value Percent: Continuous Index:

Within 8" of Joint:

Remarks:

YES



DSF Code:

Description: **Deposits Settled Fine** 

Distance (ft): 36.5 Structural Grade: 0 O&M Grade: 2 Clock Start/From: 5 7 Clock To: 1st Value:

2nd Value:

5.000 Value Percent: Continuous Index: F01 Within 8" of Joint: YES

Remarks:

Tuesday, April 25, 2023



Code: **DSF** 

Description: **Deposits Settled Fine** 

Distance (ft): 36.5 Structural Grade: 0 5 O&M Grade: Clock Start/From: 3 Clock To: 9

1st Value: 2nd Value:

Value Percent: 50.000

Continuous Index:

Within 8" of Joint: YES

Remarks:



Code: DAE

Description: **Deposits Attached Encrustation** 

Distance (ft): 38.1 Structural Grade: 0 O&M Grade: 2 Clock Start/From: 12 5 Clock To: 1st Value:

Value Percent: 5.000

Continuous Index:


Within 8" of Joint:

Remarks:

2nd Value:

YES

5 Tuesday, April 25, 2023



Code: TBD

Description: Tap Break-in/Hammer Defective

Distance (ft): 38.1
Structural Grade: 0

O&M Grade: 3

Clock Start/From: 2


Clock To:

1st Value: **6.000** 

2nd Value: Value Percent: Continuous Index:

Within 8" of Joint: YES

Remarks: **DEFECTIVE** 



Code: MSA

Description: Miscellaneous Survey Abandoned

Distance (ft): 39.2
Structural Grade: 0

O&M Grade: 0

Clock Start/From:

Clock To:
1st Value:
2nd Value:
Value Percent:
Continuous Index:

Within 8" of Joint: NO

Remarks: CAMERA CANT MAKE IT PAST

**DEBRIS.**