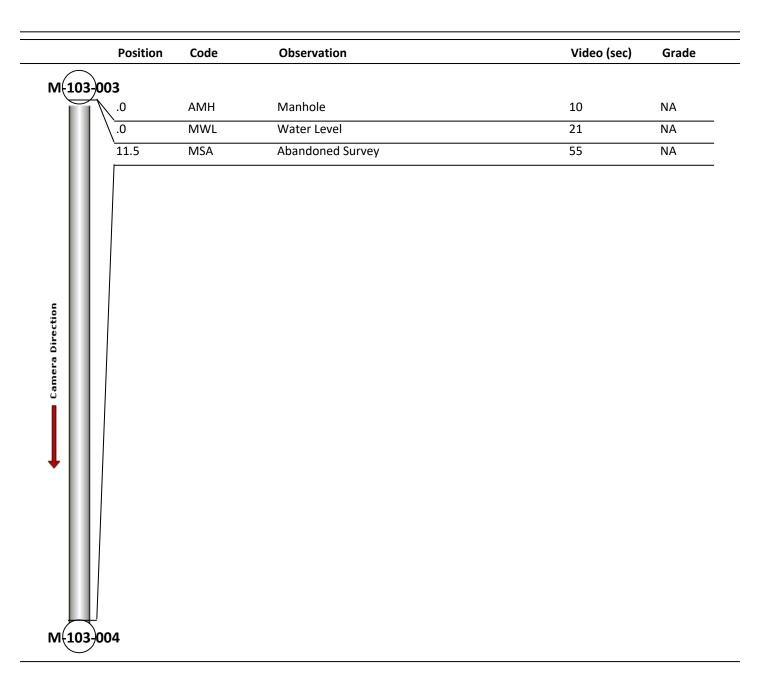


Profile/Ph	oto Observation F	Report			RedZone
Date:	09/27/2018	Weather:		Coding:	PACP 6.0
Pipe Length (ft)	: 268.0	Owner:	NA	Pre Clean:	Not Known
P.O.#:		Surveyor:	Selasie Honu	PSR:	P-103-003-004
Customer:		Clean Date:	01/01/1900	Shape:	C
Street:	40th. Ave.		Flow Control:	Not Controlled	
City:	Hobart, IN		Year Renewed:		
Location:	Light Highway		Tape/Media #:		
Purpose:	Routine Assessment		Dia/Height:	10"	
Use:	Sanitary		Material:	VCP	
Drain Area:	NA		Lining:		
Category:	NA				
Comment:					
Location Details	5:		Direction of Surv	ey: Upstream	
US MH:	M-103-004	DS MH:	M-103-003	Total Length Surveyed (ft)	: 11.5
0&M Index:	0.00	O&M Quick:	000	0 O&M Rating:	0.00
Structural Index:	0.00		ick: 000	0 Structural Rating:	0.00
Overall Index:	0.00	 Overall Quick	. 000	0 Overall Rating:	0.00





Code: Description:	AMH Manhole
Distance (ft):	.0
Structural Grade:	0
O&M Grade:	0
Clock Start/From:	
Clock To:	
1st Value:	
2nd Value:	
Value Percent:	
Continuous Index:	
Within 8" of Joint:	NO
Remarks:	M-103-003



Code: Description: MWL

Water Level

Distance (ft): .0 Structural Grade: 0 O&M Grade: 0 Clock Start/From: Clock To: 1st Value: 2nd Value: Value Percent: 5.000 Continuous Index: Within 8" of Joint: NO Remarks:



Code:	MSA
Description:	Abandoned Survey
Distance (ft):	11.5
Structural Grade:	0
O&M Grade:	0
Clock Start/From:	

O&M Grade:	0
Clock Start/From:	
Clock To:	
1st Value:	
2nd Value:	
Value Percent:	
Continuous Index:	
Within 8" of Joint:	NO
Remarks:	camera stopped