Profile/Photo Observation Report



Date: 03/23/2018 Weather: **PACP 6.0** Coding: Pipe Length (ft): 338.6 Owner: NA Pre Clean: **Not Known** P.O.#: Surveyor: Jen Costello PSR: P-203-060-031

Customer: Clean Date: 01/01/1900 Shape: C

Street: W 38TH AVE Flow Control: Not Controlled
City: Hobart, IN Year Renewed:

Location:OtherTape/Media #:Purpose:Not KnownDia/Height:12"Use:SanitaryMaterial:PVC

Drain Area: NA Lining:

Category: NA

Comment:


Location Details: Direction of Survey: Downstream

US MH: M-103-031 DS MH: M-203-060 Total Length Surveyed (ft): 6.4

2.00 2100 2.00 O&M Index: O&M Quick: O&M Rating: 0.00 0000 0.00 Structural Quick: Structural Rating: Structural Index: 2.00 2100 2.00 Overall Index: Overall Rating: Overall Quick:

P	osition	Code	Observation	Video (sec)	Grade
1(103-)031					
). ()	AMH	Manhole	10	NA
\ <u>.</u> c)	MWL	Water Level	22	NA
6.	.4	DAGS	Deposits Attached Grease	46	M 2
6	.4	MSA	Abandoned Survey	57	NA
'					
1(203)060					

Code:



Description:	Manhole		
Distance (ft):	.0		
Structural Grade:	0		
O&M Grade:	0		
Clock Start/From:			
Clock To:			
1st Value:			
2nd Value:			
Value Percent:			
Continuous Index:			
Within 8" of Joint:	NO		
Remarks:	M-103-031		

AMH



Code: MWL

Description: **Water Level**

Distance (ft): .0 Structural Grade: 0 O&M Grade: 0

Clock Start/From:

Clock To: 1st Value: 2nd Value:

Value Percent:

Continuous Index:

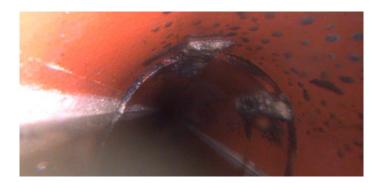
Within 8" of Joint: NO

Remarks:

30.000

Code: DAGS

Description: **Deposits Attached Grease**



Distance (ft): 6.4 Structural Grade: 0 O&M Grade: 2

Clock Start/From: 8 Clock To: 4

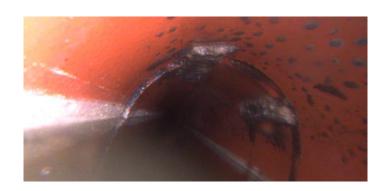
1st Value: 2nd Value:

Value Percent: 5.000

Continuous Index:

Within 8" of Joint: YES

Remarks:



Code: MSA

Description: Abandoned Survey

Distance (ft): 6.4
Structural Grade: 0

O&M Grade: 0

Clock Start/From:

Clock To: 1st Value: 2nd Value: Value Percent: Continuous Index:

Within 8" of Joint: NO

Remarks: overturned