Profile/Photo Observation Report



Date: 03/23/2018 Weather: **PACP 6.0** Coding: Pipe Length (ft): 338.6 Owner: NA Pre Clean: **Not Known** P.O.#: Jen Costello PSR: P-203-060-031 Surveyor:

Customer: Clean Date: 01/01/1900 Shape: C

Street: E 38th Ave Flow Control: Not Controlled

City: Hobart, IN Year Renewed: Location: Other Tape/Media #:

Purpose: Not Known Dia/Height: 12"
Use: Sanitary Material: PVC

Drain Area: NA Lining:

Category: NA

Comment:


Location Details: Direction of Survey: **Downstream**

US MH: M-103-031 DS MH: M-203-060 Total Length Surveyed (ft): 6.4

2.00 2100 2.00 O&M Index: O&M Quick: O&M Rating: 0.00 0000 0.00 Structural Quick: Structural Rating: Structural Index: 2.00 2100 2.00 Overall Rating: Overall Index: Overall Quick:

	Position	Code	Observation	Video (sec)	Grade
M(103-)0	31				
	.0	AMH	Manhole	10	NA
- 11	0.	MWL	Water Level	22	NA
- 11	6.4	DAGS	Deposits Attached Grease	46	M 2
-11	6.4	MSA	Abandoned Survey	57	NA
Camera Direction					
M(203)0	60				

Code:



Description:	Manhole	
Distance (ft):	.0	
Structural Grade:	0	
O&M Grade:	0	
Clock Start/From:		
Clock To:		
1st Value:		
2nd Value:		
Value Percent:		
Continuous Index:		
Within 8" of Joint:	NO	
Remarks:	M-103-031	

 AMH



Code: MWL

Description: **Water Level**

Distance (ft): .0 Structural Grade: 0 O&M Grade: 0

Clock Start/From:

Clock To: 1st Value: 2nd Value:

Value Percent:

Continuous Index:

Within 8" of Joint:

Remarks:

30.000

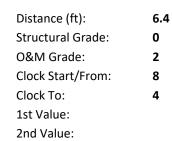
NO

2

8

4





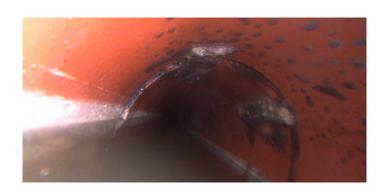
Value Percent: 5.000

Continuous Index:

Within 8" of Joint: YES

Remarks:





Code: MSA

Description: Abandoned Survey

Distance (ft): 6.4
Structural Grade: 0

O&M Grade: 0

Clock Start/From:

Clock To: 1st Value: 2nd Value: Value Percent: Continuous Index:

Within 8" of Joint: NO

Remarks: overturned