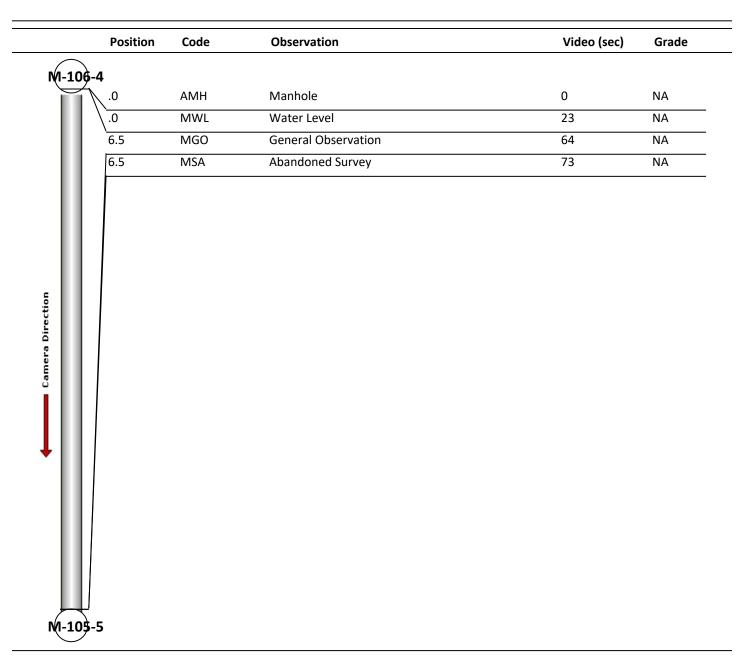


Date:	10/17/2021	Weather:		Coding:	PACP 6.0
Pipe Length (ft	-	Owner:	Hobart, IN	Pre Clean:	Not Known
P.O.#:	854_1	Surveyor:	M. Pielacha	PSR:	P-106-004-005
Customer:	Hobart, IN	Clean Date:		Shape:	С
Street:	Off 49th Avenue		Flow Control:		
City:	Hobart, IN		Year Renewed:		
Location:	Easement/Right o	of Way	Tape/Media #:	854	
Purpose:	Routine Assessme	ent	Dia/Height:	10"	
Use:	Sanitary		Material:	VCP	
Drain Area:			Lining:		
Category:	NA				
Comment:					
Location Detail	ls:		Direction of Survey	: Upstream	
US MH:	M-105-5	DS MH:	M-106-4	Total Length Surveyed (ft)	6.5
0&M Index:	0.00	O&M Quick:	0000	O&M Rating:	0.00
Structural Index:	0.00		uick: 0000	Structural Rating:	0.00
Overall Index:	0.00	Overall Quick		Overall Rating:	0.00





Code: Description:	AMH Manhole
Distance (ft):	.0
Structural Grade:	0
O&M Grade:	0
Clock Start/From:	
Clock To:	
1st Value:	
2nd Value:	
Value Percent:	
Continuous Index:	
Within 8" of Joint:	NO
Remarks:	M-106-4



Code:	MWL
Description:	Water Level
Distance (ft):	.0
	.0
Structural Grade:	0
O&M Grade:	0
Clock Start/From:	
Clock To:	
1st Value:	
2nd Value:	
Value Percent:	15.000
Continuous Index:	
Within 8" of Joint:	NO
Remarks:	



Code:	MGO
Description:	General Observation
Distance (ft): Structural Grade: O&M Grade: Clock Start/From: Clock To: 1st Value: 2nd Value: Value Percent: Continuous Index:	6.5 0 0
Within 8" of Joint:	NO
Remarks:	Line is capped



Code: Description:	MSA Abandoned Survey
Distance (ft):	6.5
Structural Grade:	0
O&M Grade:	0
Clock Start/From:	
Clock To:	
1st Value:	
2nd Value:	
Value Percent:	
Continuous Index:	
Within 8" of Joint:	NO
Remarks:	Line is capped