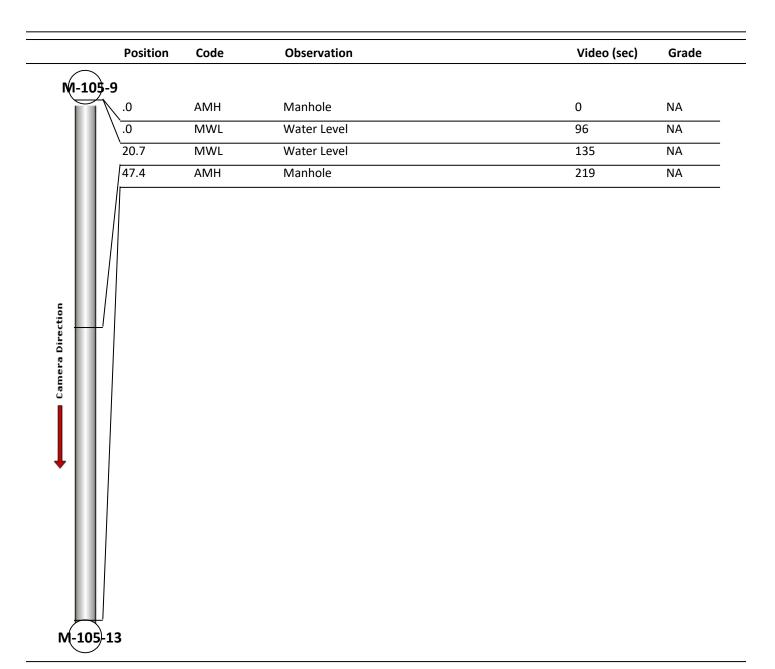


Date:	10/17/2021	Weather:		Coding:	PACP 6.0
Pipe Length (ft):		Owner:	Hobart, IN	Pre Clean:	Not Known
P.O.#:	857_1	Surveyor:	M. Pielacha	PSR:	P-105-009-013
Customer:	Hobart, IN	Clean Date:		Shape:	C
Street:	Off 49th Avenue		Flow Control:		
City:	Hobart, IN		Year Renewed:		
Location:	Easement/Right o	of Way	Tape/Media #:	857	
Purpose:	Routine Assessme	ent	Dia/Height:	12"	
Use:	Sanitary		Material:	VCP	
Drain Area:			Lining:		
Category:	NA				
Comment:					
Location Detai	ils:		Direction of Survey	: Downstream	
US MH:	M-105-9	DS MH:	M-105-13	Total Length Surveyed (ft)	: 47.4
0&M Index:	0.00	O&M Quick:	0000	O&M Rating:	0.00
Structural Index	. 0.00	Structural Qui	ick: 0000	Structural Rating:	0.00
overall Index: 0.00		Overall Quick:		Overall Rating:	0.00






Code: Description:	AMH Manhole
Distance (ft):	.0
Structural Grade:	0
O&M Grade:	0
Clock Start/From:	
Clock To:	
1st Value:	
2nd Value:	
Value Percent:	
Continuous Index:	
Within 8" of Joint:	NO
Remarks:	M-105-9

Thursday, May 4, 2023



Code:	MWL
Description:	Water Level
	•
Distance (ft):	.0
Structural Grade:	0
O&M Grade:	0
Clock Start/From:	
Clock To:	
1st Value:	
2nd Value:	
Value Percent:	10.000
Continuous Index:	
Within 8" of Joint:	NO
Remarks:	



Code: Description:	MWL Water Level
Distance (ft):	20.7
Structural Grade:	0
O&M Grade:	0
Clock Start/From:	
Clock To:	
1st Value:	
2nd Value:	
Value Percent:	60.000
Continuous Index:	
Within 8" of Joint:	NO
Remarks:	



Code: Description:	AMH Manhole
Distance (ft):	47.4
Structural Grade:	0
O&M Grade:	0
Clock Start/From:	
Clock To:	
1st Value:	
2nd Value:	
Value Percent:	
Continuous Index:	
Within 8" of Joint:	NO
Remarks:	M-105-13