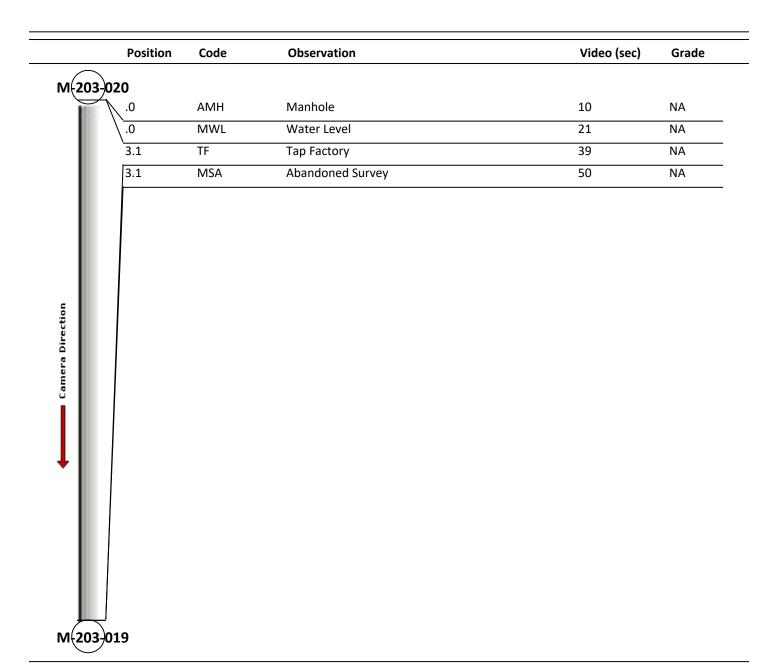
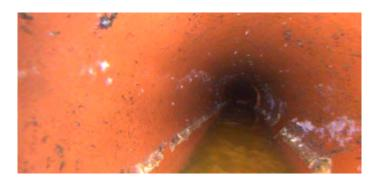
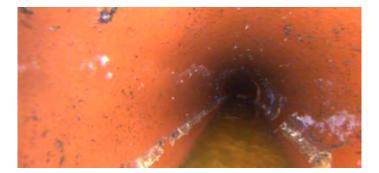
Profile/Ph	oto Observation I	Report				RedZone
Date:	09/24/2018	Weather:		(Coding:	PACP 6.0
Pipe Length (ft)	: 100.5	Owner:	NA	F	Pre Clean:	Not Known
P.O.#:		Surveyor:	Selasie Honu	F	SR:	P-203-020-019
Customer:		Clean Date:	01/01/1900	S	hape:	С
Street:	PARKER ST		Flow Control:	Ν	lot Controlled	
City:	Hobart, IN		Year Renewed:			
Location:	Light Highway		Tape/Media #:			
Purpose:	Routine Assessment		Dia/Height:	8	"	
Use:	Sanitary		Material:	V	СР	
Drain Area:	NA		Lining:			
Category:	NA					
Comment:						
Location Detail	s:		Direction of Su	rvey: C	ownstream	
US MH:	M-203-020	DS MH:	M-203-019	Total Length	Surveyed (ft):	3.1
0&M Index:	0.00	O&M Quick:	00	0 0 0&I	V Rating:	0.00
tructural Index:	0.00	Structural Qu	iick: 00	00 Stru	ctural Rating:	0.00
Overall Index:	0.00	 Overall Quick		00 Ove	rall Rating:	0.00





Code: Description:	AMH Manhole
Distance (ft):	.0
Structural Grade:	0
O&M Grade:	0
Clock Start/From:	
Clock To:	
1st Value:	
2nd Value:	
Value Percent:	
Continuous Index:	
Within 8" of Joint:	NO
Remarks:	M-203-020



Code: MWL Description: Water Level

.0
0
0
5.000
NO



Code: Description:	TF Tap Factory
Distance (ft):	3.1
Structural Grade:	0
O&M Grade:	0
Clock Start/From:	3
Clock To:	
1st Value:	4.000
2nd Value:	
Value Percent:	
Continuous Index:	
Within 8" of Joint:	
Remarks:	



Code:MSADescription:Abandoned Survey

Distance (ft):	3.1
Structural Grade:	0
O&M Grade:	0
Clock Start/From:	
Clock To:	
1st Value:	
2nd Value:	
Value Percent:	
Continuous Index:	
Within 8" of Joint:	NO
Remarks:	camera stopped

Thursday, November 16, 2023