Profile/Photo Observation Report



Date: 03/25/2018 Weather: **PACP 6.0** Coding: Pipe Length (ft): 163.9 Owner: NA Pre Clean: **Not Known** P.O.#: **Byrd Fitzgerald** PSR: Surveyor: P-203-031-032

Customer: Clean Date: 01/01/1900 Shape: C

Street: E 38th Ave Flow Control: Not Controlled
City: Hobart, IN Year Renewed:

Location:OtherTape/Media #:Purpose:Not KnownDia/Height:8"Use:SanitaryMaterial:VCP

Drain Area: NA Lining:

Category: NA

Comment:

Location Details: Direction of Survey: **Downstream**

US MH: M-203-031 DS MH: M-203-032 Total Length Surveyed (ft): 35.2

1.00 1100 1.00 O&M Index: O&M Quick: O&M Rating: 0.00 0000 0.00 Structural Quick: Structural Rating: Structural Index: 1.00 1100 1.00 Overall Rating: Overall Index: Overall Quick:

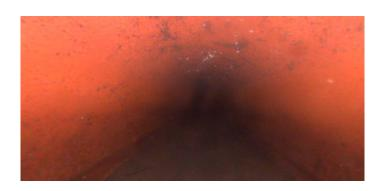
	Position	Code	Observation	Video (sec)	Grade
203-0	31				
	.0	AMH	Manhole	10	NA
ш	0.	MWL	Water Level	21	NA
ш	19.6	RFJ	Roots Fine Joint	72	M 1
ш	35.2	MSA	Abandoned Survey	114	NA

Code:



Description:	Manhole
Distance (ft):	.0
Structural Grade:	0
O&M Grade:	0
Clock Start/From:	
Clock To:	
1st Value:	
2nd Value:	
Value Percent:	
Continuous Index:	
Within 8" of Joint:	NO
Remarks:	M-203-031

AMH



Code: MWL

Description: **Water Level**

Distance (ft): .0 Structural Grade: 0 O&M Grade: 0

Clock Start/From:

Clock To: 1st Value: 2nd Value:

Value Percent:

Continuous Index:


Within 8" of Joint:

Remarks:

5.000

NO

YES



Code: RFJ

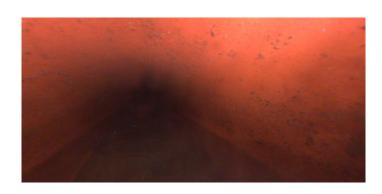
Description: **Roots Fine Joint**

Distance (ft): 19.6 Structural Grade: 0 O&M Grade: 1 Clock Start/From: 3 Clock To: 1st Value:

2nd Value: Value Percent: Continuous Index:

Within 8" of Joint:

Remarks:



Code: MSA

Description: Abandoned Survey

Distance (ft): 35.2
Structural Grade: 0

O&M Grade: 0

Clock Start/From:

Clock To: 1st Value: 2nd Value: Value Percent: Continuous Index:

Within 8" of Joint: NO

Remarks: camera stopped/no blockage