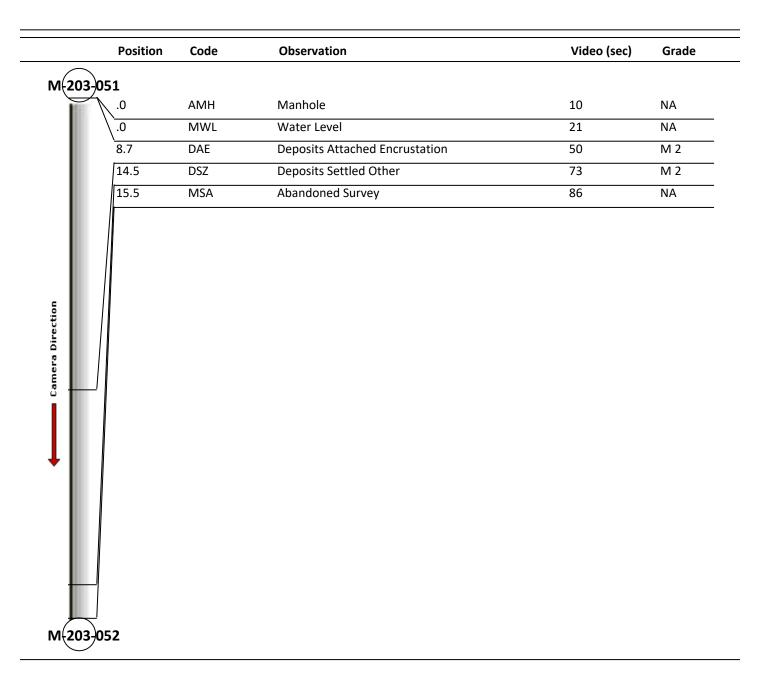
Profile/Ph	oto Observatio	n Report				RedZone
Date:	03/24/2018	Weather:			Coding:	PACP 6.0
Pipe Length (ft	): <b>262.1</b>	Owner:	NA		Pre Clean:	Not Known
P.O.#:		Surveyor:	Byrd Fitzg	erald	PSR:	P-203-052-051
Customer:		Clean Date	: 01/01/19	00	Shape:	С
Street: ALLEY BETWEEN SANDUSKY ST & EV		EV Flow Contro	Flow Control:			
City:	Hobart, IN		Year Renew	ved:		
Location:	Other		Tape/Medi	a #:		
Purpose:	Not Known		Dia/Height:		12"	
Use:	Sanitary		Material:		VCP	
Drain Area:	NA		Lining:			
Category:	NA					
Comment:						
Location Detail	ls:		Direction o	f Survey:	Downstream	
US MH:	M-203-051	DS MH:	M-203-052	То	tal Length Surveyed (ft)	15.5
0&M Index:	2.00	O&M Quick	:	2200	O&M Rating:	4.00
itructural Index:	0.00	Structural Q		0000	Structural Rating:	0.00
Overall Index:	2.00	Overall Quid	ck:	2200	Overall Rating:	4.00



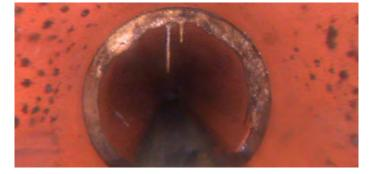


Code:	АМН	
Description:	Manhole	
Distance (ft):	.0	
Structural Grade:	0	
O&M Grade:	0	
Clock Start/From:		
Clock To:		
1st Value:		
2nd Value:		
Value Percent:		
Continuous Index:		
Within 8" of Joint:	NO	
Remarks:	M-203-051	



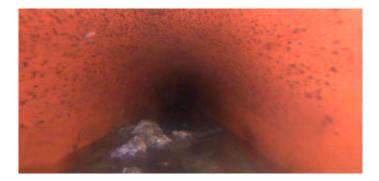
Code: MWL Description: Water Level

Distance (ft):	.0
Structural Grade:	0
O&M Grade:	0
Clock Start/From:	
Clock To:	
1st Value:	
2nd Value:	
Value Percent:	5.000
Continuous Index:	
Within 8" of Joint:	NO
Remarks:	



Code:	DAE
Description:	<b>Deposits Attached Encrustation</b>

Distance (ft):	8.7
Structural Grade:	0
O&M Grade:	2
Clock Start/From:	10
Clock To:	4
1st Value:	
2nd Value:	
Value Percent:	5.000
Continuous Index:	
Within 8" of Joint:	YES
Remarks:	



Code:DSZDescription:Deposits Settled Other

14.5
0
2
6
5.000
NO
debris

Code: Description: MSA Abandoned Survey



Distance (ft):	15.5
Structural Grade:	0
O&M Grade:	0
Clock Start/From:	
Clock To:	
1st Value:	
2nd Value:	
Value Percent:	
Continuous Index:	
Within 8" of Joint:	NO
Remarks:	stuck in debris