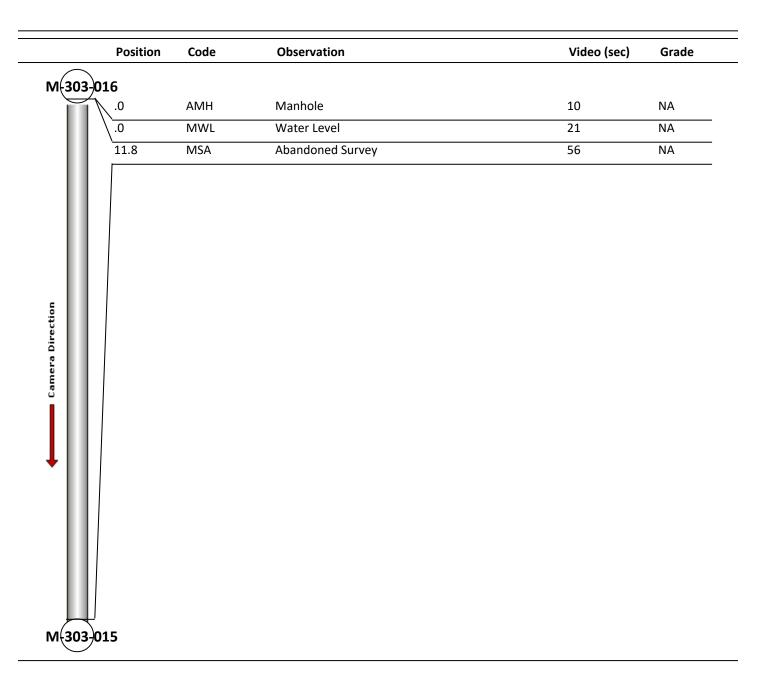

Profile/Ph	oto Observation	Report			RedZone
Date:	09/29/2018	Weather:		Coding:	PACP 6.0
Pipe Length (ft): 47.3	Owner:	NA	Pre Clean:	Not Known
P.O.#:		Surveyor:	Selasie Honu	PSR:	P-303-016-015
Customer:		Clean Date:	01/01/1900	Shape:	С
Street:	39th. Ave.		Flow Control:	Not Controlled	
City:	Hobart, IN		Year Renewed:		
Location:	Light Highway		Tape/Media #:		
Purpose:	Routine Assessmen	t	Dia/Height:	10"	
Use:	Sanitary		Material:	VCP	
Drain Area:	NA		Lining:		
Category:	NA				
Comment:					
Location Detail	ls:		Direction of Surv	vey: Upstream	
US MH:	M-303-015	DS MH:	M-303-016	Total Length Surveyed (ft)): 11.8
0&M Index:	0.00	O&M Quick:	000	0 O&M Rating:	0.00
tructural Index:	0.00	Structural Qu	ick: 000		0.00
Overall Index:	0.00	Overall Quick	. 000	0 Overall Rating:	0.00





Code: Description:	AMH Manhole
Distance (ft):	.0
Structural Grade:	0
O&M Grade:	0
Clock Start/From:	
Clock To:	
1st Value:	
2nd Value:	
Value Percent:	
Continuous Index:	
Within 8" of Joint:	NO
Remarks:	M-303-016

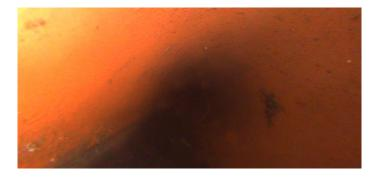


Code: Description: MWL

Water Level

Distance (ft): .0 Structural Grade: 0 O&M Grade: 0 Clock Start/From: Clock To: 1st Value: 2nd Value: Value Percent: 5.000 Continuous Index: Within 8" of Joint: NO Remarks:

Code:



	-	
Description:	Abandoned Survey	
Distance (ft):	11.8	
Structural Grade:	0	
O&M Grade:	0	
Clock Start/From:		
Clock To:		
1st Value:		
2nd Value:		
Value Percent:		
Continuous Index:		
Within 8" of Joint:	NO	
Remarks:	camera stopped	

MSA