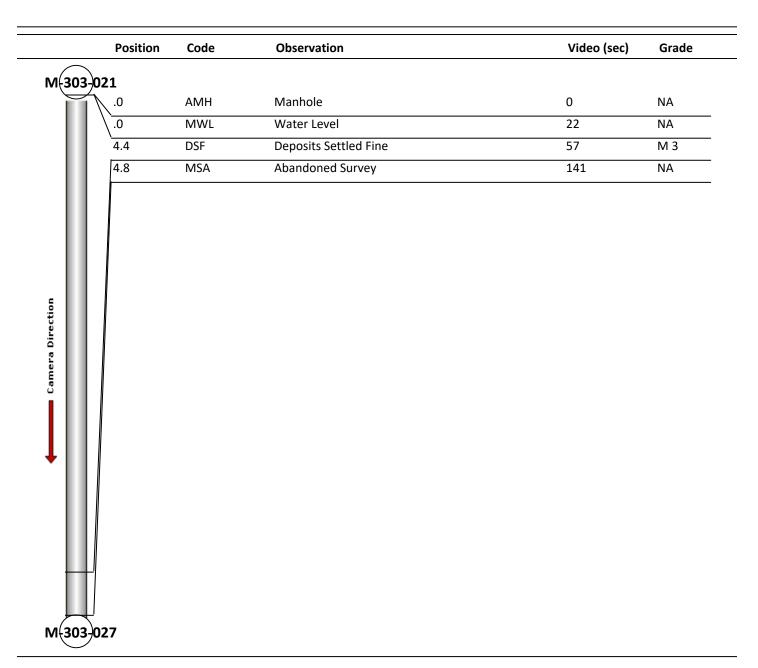
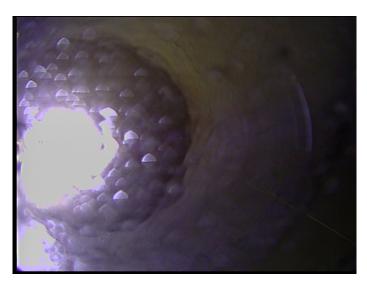
Date:	04/07/2018	Weather:			Coding:	PACP 6.0
Pipe Length (ft	:):	Owner:	City of Ho	bart	Pre Clean:	No Pre-Cleaning
P.O.#:	4-1	Surveyor:	M. Pielach	a	PSR:	M-303-021-M-303-027
Customer:	City of Hobart	Clean Date:			Shape:	C
Street:	Ridgelawn Drive		Flow Contro	ol:	Not Controlled	
City:	Hobart, IN		Year Renew	ed:		
Location:	Light Highway		Tape/Media	a #:	DEP 4	
Purpose:	Reversal		Dia/Height:		18"	
Use:	Sanitary		Material:		VCP	
Drain Area:			Lining:			
Category:	NA					
Comment:						
Location Detai	ls:		Direction of	Survey:	Downstream	
US MH:	M-303-021	DS MH:	M-303-027	٦	Fotal Length Surveyed (ft)	: 4.8
0&M Index:	3.00	O&M Quick:		3100	O&M Rating:	3.00
tructural Index	0.00	Structural Qu	uick:	0000	Structural Rating:	0.00
Overall Index:	3.00	Overall Quic		3100	Overall Rating:	3.00






Code: Description:	AMH Manhole
Description.	Walmole
Distance (ft):	.0
Structural Grade:	0
O&M Grade:	0
Clock Start/From:	
Clock To:	
1st Value:	
2nd Value:	
Value Percent:	
Continuous Index:	
Within 8" of Joint:	NO
Remarks:	M-303-021

Friday, October 1, 2021



Code:	MWL
Description:	Water Level
Distance (ft):	.0
Distance (ft):	.0
Structural Grade:	0
O&M Grade:	0
Clock Start/From:	
Clock To:	
1st Value:	
2nd Value:	
Value Percent:	15.000
Continuous Index:	
Within 8" of Joint:	NO
Remarks:	



Code:	DSF
Description:	Deposits Settled Fine
Distance (ft): Structural Grade: O&M Grade: Clock Start/From: Clock To: 1st Value: 2nd Value: Value Percent: Continuous Index: Within 8" of Joint: Remarks:	4.4 0 3 4 8 15.000 YES



Code:	MSA
Description:	Abandoned Survey
Distance (ft): Structural Grade: O&M Grade: Clock Start/From: Clock To: 1st Value: 2nd Value: Value Percent: Continuous Index: Within 8" of Joint: Remarks:	4.8 0 0 NO deep sediment