Profile/Photo Observation Report



Profile/Photo Observation Report							
Date:	10/15/2021	Weather:			Coding:	PACP 6.0	
Pipe Length (ft):		Owner: Hobart, IN		Pre Clean:	Not Known		
P.O.#:	805_1	Surveyor:	M. Pielach	a	PSR:	P-303-028-027	
Customer:	Hobart, IN	Clean Date:			Shape:	С	
Street:	Ridgelawn Drive		Flow Contro	l:			
City:	Hobart, IN		Year Renewe	ed:			
Location:	Location: Light Highway		Tape/Media #:		805		
Purpose:	Routine Assessment	:	Dia/Height:		10"		
Use:	Sanitary		Material:		VCP		
Drain Area:			Lining:				
Category:	NA						
Comment:							
Location Details	s:		Direction of	Survey:	Upstream		
US MH:	M-303-27	DS MH:	M-303-28	Tot	tal Length Surveyed (ft)	9.6	
O&M Index:	3.00	O&M Quick:		3100	O&M Rating:	3.00	
Structural Index:	0.00	Structural Qu	ick:	0000	Structural Rating:	0.00	
Overall Index:	3.00	— Overall Quick	:	3100	Overall Rating:	3.00	

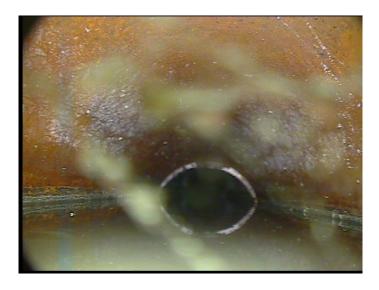
Thursday, May 4, 2023

Position	Code	Observation	Video (sec)	Grade
-303-28				
0.	AMH	Manhole	0	NA
0.	MWL	Water Level	109	NA
9.6	DSF	Deposits Settled Fine	190	M 3
9.6	MSA	Abandoned Survey	225	NA



Code: Description:	AMH Manhole		
Distance (ft):	.0		
Structural Grade:	0		
O&M Grade:	0		
Clock Start/From:			
Clock To:			
1st Value:			
2nd Value:			
Value Percent:			
Continuous Index:			
Within 8" of Joint:	NO		
Remarks:	M-303-28		

Thursday, May 4, 2023 2



Code: MWL

Description: Water Level

Distance (ft): .0
Structural Grade: 0

O&M Grade: **0**

Clock Start/From:

Clock To: 1st Value:

2nd Value:

Value Percent:


Continuous Index:

Within 8" of Joint:

50.000

NO

Remarks:



Code: **DSF**

Description: Deposits Settled Fine

Distance (ft): 9.6
Structural Grade: 0
O&M Grade: 3
Clock Start/From: 4
Clock To: 8
1st Value:

2nd Value:


Value Percent: 20.000

Continuous Index:

Within 8" of Joint: NO

Remarks:

Thursday, May 4, 2023 3



Code: MSA

Description: Abandoned Survey

Distance (ft): 9.6
Structural Grade: 0

O&M Grade: 0

Clock Start/From:

Clock To: 1st Value: 2nd Value: Value Percent: Continuous Index:

Within 8" of Joint: NO

Remarks: Deep sediment

Thursday, May 4, 2023 4