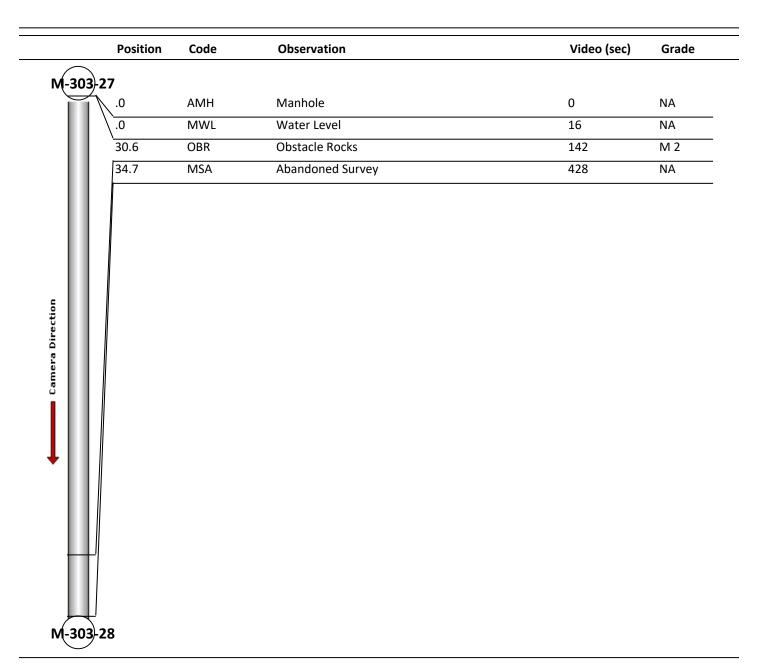
Date:	10/18/2021	Weather:		Coding:	PACP 6.0
Pipe Length (ft	:):	Owner:	Hobart, IN	Pre Clean:	Not Known
P.O.#:	876_1	Surveyor:	M. Pielacha	PSR:	P-303-028-027
Customer:	Hobart, IN	Clean Date:		Shape:	С
Street:	Off Ridgelawn Dri	ve	Flow Control:		
City:	Hobart, IN		Year Renewed:		
Location:	Easement/Right o	of Way	Tape/Media #:	876	
Purpose:	Routine Assessme	ent	Dia/Height:	10"	
Use:	Sanitary		Material:	VCP	
Drain Area:			Lining:		
Category:	NA				
Comment:					
Location Detai	ls:		Direction of Surve	ey: Downstream	
US MH:	M-303-27	DS MH:	M-303-28	Total Length Surveyed (f	t): <b>34.7</b>
D&M Index:	2.00	O&M Quick:	2100	0 O&M Rating:	2.00
Structural Index	0.00	Structural Qui		Structural Rating	
Overall Index: 2.00		Overall Quick:			2.00






Code: Description:	AMH Manhole
Distance (ft):	.0
Structural Grade:	0
O&M Grade:	0
Clock Start/From:	
Clock To:	
1st Value:	
2nd Value:	
Value Percent:	
Continuous Index:	
Within 8" of Joint:	NO
Remarks:	M-303-27


Thursday, May 4, 2023



Code:	MWL
Description:	Water Level
Distance (ft):	0
Distance (ft):	.0
Structural Grade:	0
O&M Grade:	0
Clock Start/From:	
Clock To:	
1st Value:	
2nd Value:	
Value Percent:	5.000
Continuous Index:	
Within 8" of Joint:	NO
Remarks:	



Code: Description:	OBR Obstacle Rocks
Distance (ft):	30.6
Structural Grade:	0
O&M Grade:	2
Clock Start/From:	5
Clock To:	7
1st Value:	
2nd Value:	
Value Percent:	10.000
Continuous Index:	
Within 8" of Joint:	NO
Remarks:	



Code: Description:	MSA Abandoned Survey
Distance (ft): Structural Grade: O&M Grade: Clock Start/From: Clock To: 1st Value: 2nd Value: Value Percent: Continuous Index: Within 8" of Joint:	34.7 0 0
Remarks:	Under water debris/rock