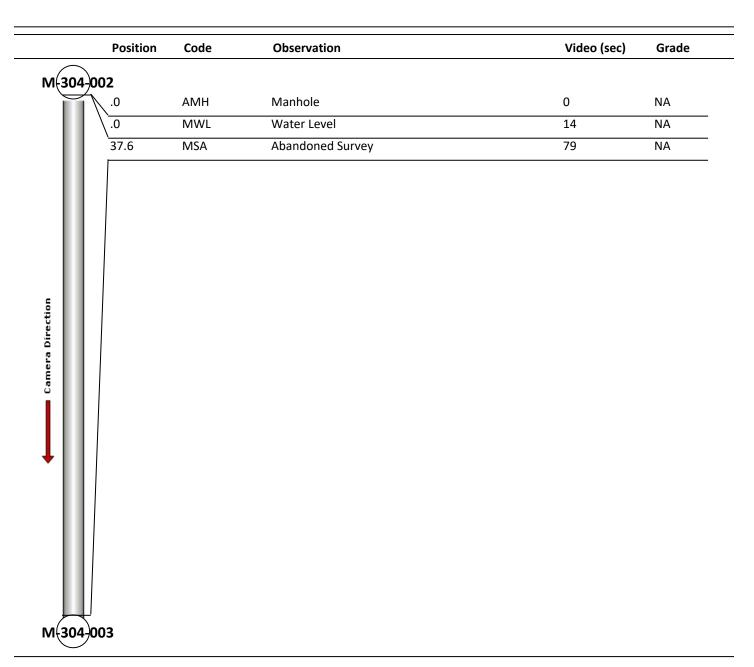

Date:	04/07/2018	Weather:		Coding:	PACP 6.0
Pipe Length (	-	Owner:	City of Hobart	Pre Clean:	No Pre-Cleaning
P.O.#:	14-2	Surveyor:	M. Pielacha	PSR:	M-304-003-M-304-002
Customer:	City of Hobart	Clean Date:		Shape:	C
Street:	Old Ridge Road		Flow Control:	Not Controlled	
City:	Hobart, IN		Year Renewed:		
Location:	Light Highway		Tape/Media #:	DEP 14	
Purpose:	Reversal		Dia/Height:	18"	
Use:	Sanitary		Material:	VCP	
Drain Area:			Lining:		
Category:	NA				
Comment:					
Location Details:			Direction of Surve	y: Upstream	
US MH:	M-304-003	DS MH:	M-304-002	Total Length Surveyed (ft)	: <b>37.6</b>
0&M Index:	0.00	O&M Quick:	0000	O&M Rating:	0.00
tructural Inde	x: 0.00	Structural Qu	ick: 0000	Structural Rating:	0.00
Overall Index:	0.00	Overall Quick		Overall Rating:	0.00






Code: Description:	AMH Manhole
Distance (ft):	.0
Structural Grade:	0
O&M Grade:	0
Clock Start/From:	
Clock To:	
1st Value:	
2nd Value:	
Value Percent:	
Continuous Index:	
Within 8" of Joint:	NO
Remarks:	M-304-002

Thursday, May 4, 2023



Code:	MWL
Description:	Water Level
Distance (ft):	.0
( )	
Structural Grade:	0
O&M Grade:	0
Clock Start/From:	
Clock To:	
1st Value:	
2nd Value:	
Value Percent:	15.000
Continuous Index:	
Within 8" of Joint:	NO
Remarks:	



Code: Description:	MSA Abandoned Survey
Distance (ft):	37.6
Structural Grade:	0
O&M Grade:	0
Clock Start/From:	
Clock To:	
1st Value:	
2nd Value:	
Value Percent:	
Continuous Index:	
Within 8" of Joint:	NO
Remarks:	reverse complete