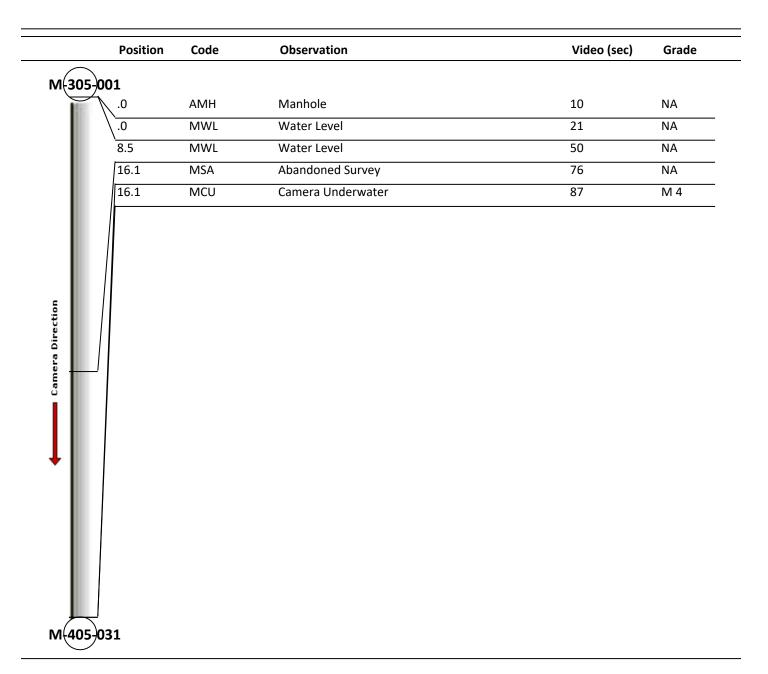
Date:	04/19/2018	Weather:		Coding:	PACP 6.0
Pipe Length (ft		Owner:	NA	Pre Clean:	No Pre-Cleaning
P.O.#:		Surveyor:	Jen Costello	PSR:	P-305-001-031
Customer:		Clean Date:	01/01/1900	Shape:	C
Street:	CRESTWOOD DR		Flow Control:	Not Controlled	
City:	Hobart, IN		Year Renewed:		
Location:	Yard		Tape/Media #:		
Purpose:	Routine Assessment	t	Dia/Height:	10"	
Use:	Sanitary		Material:	PVC	
Drain Area:	NA		Lining:	Cured in Place	
Category:	NA				
Comment:					
Location Detail	s:		Direction of Surve	ey: Downstream	
US MH:	M-305-001	DS MH:	M-405-031	Total Length Surveyed (ft)	: 16.1
D&M Index:	4.00	O&M Quick:	4100	O&M Rating:	4.00
Structural Index:	0.00	Structural Qu	uick: 0000	C	0.00
Overall Index:	4.00	Overall Quick			4.00






Code: Description:	AMH Manhole
Distance (ft):	.0
Structural Grade:	0
O&M Grade:	0
Clock Start/From:	
Clock To:	
1st Value:	
2nd Value:	
Value Percent:	
Continuous Index:	
Within 8" of Joint:	NO
Remarks:	M-305-001

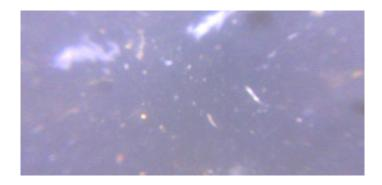


Code: MWL Description: Water Level

.0
0
0
10.000
NO



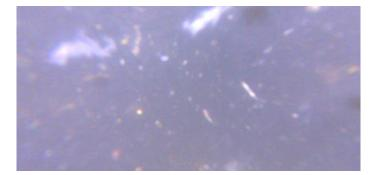
Code: Description:	MWL Water Level
Distance (ft):	8.5
Structural Grade:	0
O&M Grade:	0
Clock Start/From:	
Clock To:	
1st Value:	
2nd Value:	
Value Percent:	50.000
Continuous Index:	
Within 8" of Joint:	NO
Remarks:	



Code: MSA Description: Abandoned Survey Distance (ft): 16.1 Structural Grade: 0 O&M Grade: 0 Clock Start/From: Clock To: 1st Value: 2nd Value: Value Percent: Continuous Index:

NO

mcu



Code:	
Description:	

Remarks:

Within 8" of Joint:

MCU Camera Underwater

Distance (ft):	16.1
Structural Grade:	0
O&M Grade:	4
Clock Start/From:	
Clock To:	
1st Value:	
2nd Value:	
Value Percent:	
Continuous Index:	
Within 8" of Joint:	NO
Remarks:	