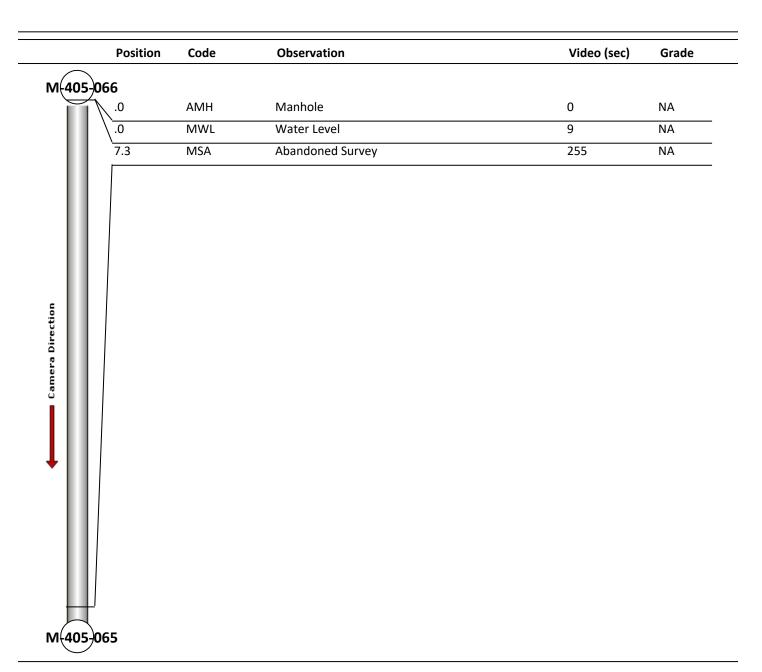

Date:	04/27/2018	Weather:		Coding:	PACP 6.0
Pipe Length (ft):		Owner:	City of Hobart	Pre Clean:	No Pre-Cleaning
P.O.#:	110	Surveyor:	M. Pielacha	PSR:	P-405-065-066
Customer:	City of Hobart	Clean Date:		Shape:	С
Street:	2nd Street		Flow Control:	Not Controlled	ł
City:	Hobart, IN		Year Renewed:		
Location:	Light Highway		Tape/Media #:	DEP 110	
Purpose:	Routine Assessme	nt	Dia/Height:	6"	
Use:	Sanitary		Material:	VCP	
Drain Area:			Lining:		
Category:	NA				
Comment:	YES501824 Submit	al 2			
Location Deta	ils:		Direction of Surv	ey: Upstream	
US MH:	M-405-065	DS MH:	M-405-066	Total Length Surveyed (ft): 7.5
D&M Index:	0.00	O&M Quick:	0000	0 O&M Rating:	0.00
Structural Index: 0.00		Structural Q	uick: 0000	D Structural Rating:	0.00
Overall Index:	0.00	Overall Quic			0.00






Code: Description:	AMH Manhole
Distance (ft):	.0
Structural Grade:	0
O&M Grade:	0
Clock Start/From:	
Clock To:	
1st Value:	
2nd Value:	
Value Percent:	
Continuous Index:	
Within 8" of Joint:	NO
Remarks:	M-405-066

Thursday, May 4, 2023



Code:	MWL
Description:	Water Level
	_
Distance (ft):	.0
Structural Grade:	0
O&M Grade:	0
Clock Start/From:	
Clock To:	
1st Value:	
2nd Value:	
Value Percent:	10.000
Continuous Index:	
Within 8" of Joint:	NO
Remarks:	



Code: Description:	MSA Abandoned Survey
Distance (ft):	7.3
Structural Grade:	0
O&M Grade:	0
Clock Start/From:	
Clock To:	
1st Value:	
2nd Value:	
Value Percent:	
Continuous Index:	
Within 8" of Joint:	NO
Remarks:	Underwater debris