Profile/Photo Observation Report




	oto Observation	•				ROBOTICS	
Date:	10/24/2021	Weather:			Coding:	PACP 6.0	
Pipe Length (ft):		Owner:	Hobart, IN		Pre Clean:	Not Known	
P.O.#:	995_1	Surveyor:	M. Pielacl	na	PSR:	P-603-018-067	
Customer:	Hobart, IN	Clean Date	:		Shape:	С	
Street:	37th Avenue		Flow Contro	ol:			
City:	Hobart, IN		Year Renew	ved:			
Location:	Light Highway		Tape/Media #:		995		
Purpose:	Routine Assessmen	nt	Dia/Height:		8"		
Use:	Sanitary		Material:		VCP		
Drain Area:			Lining:				
Category:	NA						
Comment:							
Location Details:			Direction of Survey:		Upstream		
US MH:	M-503-67	DS MH:	M-603-18	To	otal Length Surveyed (ft)	332.8	
0&M Index:	2.00	O&M Quick	:	2100	O&M Rating:	2.00	
tructural Index	3.50	Structural O		5121	Structural Rating:	7.00	
Overall Index:	3.00	Overall Quid		5122	Overall Rating:	9.00	

Thursday, May 4, 2023

	Position	Code	Observation	Video (sec)	Grade
-603-2	18				
	0.	AMH	Manhole	0	NA
H	\.0	MWL	Water Level	38	NA
	17.6	FC	Fracture Circumferential	73	S 2
Ш,	17.6	DAE	Deposits Attached Encrustation	81	M 2
ш	28.2	MWL	Water Level	116	NA
ш	146.2	TF	Tap Factory	325	NA
ш	196.8	В	Broken	410	S 5
ш	332.8	AMH	Manhole	618	NA

Code:



Description:	Manhole		
Distance (ft):	.0		
Structural Grade:	0		
O&M Grade:	0		
Clock Start/From:			
Clock To:			
1st Value:			
2nd Value:			
Value Percent:			
Continuous Index:			
Within 8" of Joint:	NO		
Remarks:	M-603-18		

 AMH

Thursday, May 4, 2023 2



Code: MWL

Description: **Water Level**

Distance (ft): .0 Structural Grade: 0 O&M Grade: 0

Clock Start/From:

Clock To: 1st Value: 2nd Value:

Value Percent: 15.000

Continuous Index:

Within 8" of Joint: NO

Remarks:



Code: FC

Description: **Fracture Circumferential**


Distance (ft): 17.6 Structural Grade: 2 O&M Grade: 0 Clock Start/From: 9 Clock To: 12 1st Value:

2nd Value: Value Percent: Continuous Index:

Within 8" of Joint: YES

Remarks:

3 Thursday, May 4, 2023



Code: DAE

Description: Deposits Attached Encrustation

Distance (ft): 17.6
Structural Grade: 0
O&M Grade: 2
Clock Start/From: 7
Clock To: 5

1st Value: 2nd Value:

Value Percent: 5.000

Continuous Index:

Within 8" of Joint:

Remarks:

YES



Code: MWL

Description: Water Level

Distance (ft): 28.2
Structural Grade: 0
O&M Grade: 0

Clock Start/From:

Clock To: 1st Value: 2nd Value:

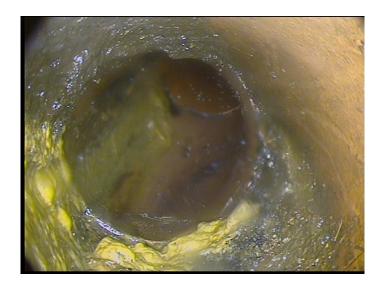
Value Percent: 45.000

Continuous Index:

Within 8" of Joint: NO

Remarks:

Thursday, May 4, 2023 4



Code: TF

Description: **Tap Factory**

Distance (ft): 146.2 Structural Grade: 0 O&M Grade: 0 Clock Start/From: 10

Clock To:

1st Value: 4.000

NO

Broken

YES

2nd Value: Value Percent: Continuous Index:

Within 8" of Joint:

Remarks:


Code: В Description:

Distance (ft): 196.8 Structural Grade: 5 O&M Grade: 0 Clock Start/From: 9 Clock To: 12 1st Value: 2nd Value: Value Percent:

Continuous Index: Within 8" of Joint:

Remarks:

5 Thursday, May 4, 2023



Code: AMH
Description: Manhole

Distance (ft): 332.8
Structural Grade: 0
O&M Grade: 0

Clock Start/From:

Clock To: 1st Value: 2nd Value: Value Percent: Continuous Index:

Within 8" of Joint: NO

Remarks: M-503-67

Thursday, May 4, 2023 6