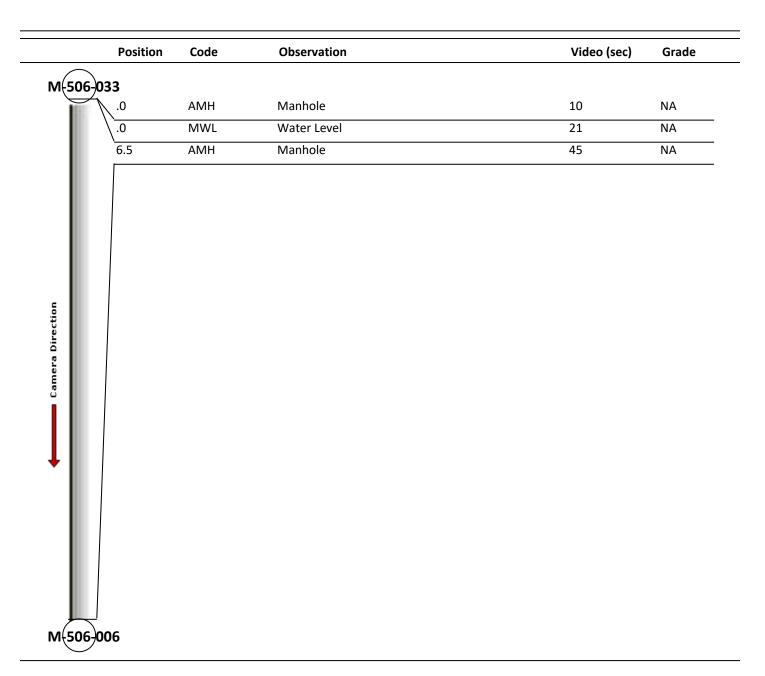
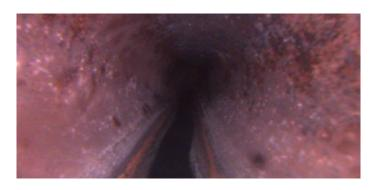
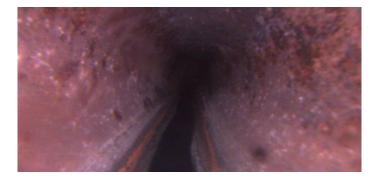
Profile/Pho	oto Observatio	n Report			RedZone
Date:	04/06/2018	Weather:		Coding:	PACP 6.0
Pipe Length (ft)	: 36.7	Owner:	NA	Pre Clean:	No Pre-Cleaning
P.O.#:		Surveyor:	Jen Costello	PSR:	P-506-033-006
Customer:		Clean Date:	01/01/1900	Shape:	С
Street:	W 8TH ST & S COLORADO ST		Flow Control:	Not Controlle	ed
City:	Hobart, IN		Year Renewed:		
Location:	Yard		Tape/Media #:		
Purpose:	Routine Assessm	ent	Dia/Height:	10"	
Use:	Sanitary		Material:	VCP	
Drain Area:	NA		Lining:		
Category:	NA				
Comment:	Flow direction is	Flow direction is marked wrong.			
Location Details	5:		Direction of Sur	vey: Upstream	
US MH:	M-506-006	DS MH:	M-506-033	Total Length Surveyed (ft): 6.5
D&M Index:	0.00	O&M Quick:	000	00 O&M Rating:	0.00
Structural Index:	0.00	Structural Q	uick: 000	00 Structural Ratin	g: 0.00
Overall Index:	0.00	Overall Quic	k: 000	00 Overall Rating:	0.00





Code: Description:	AMH Manhole
Distance (ft):	.0
Structural Grade:	0
O&M Grade:	0
Clock Start/From:	
Clock To:	
1st Value:	
2nd Value:	
Value Percent:	
Continuous Index:	
Within 8" of Joint:	NO
Remarks:	M-506-033



Code: MWL Description: Water Level

Distance (ft):	.0
Structural Grade:	0
O&M Grade:	0
Clock Start/From:	
Clock To:	
1st Value:	
2nd Value:	
Value Percent:	5.000
Continuous Index:	
Within 8" of Joint:	NO
Remarks:	



Code: Description:	AMH Manhole
Distance (ft):	6.5
Structural Grade:	0
O&M Grade:	0
Clock Start/From:	
Clock To:	
1st Value:	
2nd Value:	
Value Percent:	
Continuous Index:	
Within 8" of Joint:	NO
Remarks:	M-506-006