Profile/Photo Observation Report



Date: 10/09/2018 Weather: **PACP 6.0** Coding: Pipe Length (ft): 239.0 Owner: NA Pre Clean: **Not Known** P.O.#: PSR: P-507-012-011 Surveyor: Selasie Honu

Customer: Clean Date: 01/01/1900 Shape: C

Street: Colorado St. Flow Control: Not Controlled

City: Hobart, IN Year Renewed:
Location: Light Highway Tape/Media #:

Purpose: Routine Assessment Dia/Height: 12"
Use: Sanitary Material: VCP

Drain Area: **NA** Lining:

Category: NA

Comment:

Location Details: Direction of Survey: Upstream

US MH: M-507-011 DS MH: M-507-012 Total Length Surveyed (ft): 36.6

1.38 3121 11.00 O&M Index: O&M Quick: O&M Rating: 3.00 3100 3.00 Structural Quick: Structural Rating: Structural Index: 3221 1.56 14.00 Overall Quick: Overall Rating: Overall Index:

Position	Code	Observation	Video (sec)	Grade
012				
.0	АМН	Manhole	10	NA
0.	MWL	Water Level	21	NA
15.0	RFJ	Roots Fine Joint	62	M 1
20.6	RFJ	Roots Fine Joint	85	M 1
23.4	RFJ	Roots Fine Joint	102	M 1
26.6	RFJ	Roots Fine Joint	120	M 1
27.1	TF	Tap Factory	132	NA
29.7	RFJ	Roots Fine Joint	149	M 1
30.1	TF	Tap Factory	161	NA
32.0	DAE	Deposits Attached Encrustation	176	M 2
34.5	FL	Fracture Longitudinal	192	S 3
35.4	RFJ	Roots Fine Joint	205	M 1
35.9	DSC	Deposits Settled Compacted	218	M 3
36.6	MSA	Abandoned Survey	231	NA

Code:

Description:



Distance (ft):	.0
Structural Grade:	0
O&M Grade:	0
Clock Start/From:	
Clock To:	
1st Value:	
2nd Value:	
Value Percent:	
Continuous Index:	
Within 8" of Joint:	NO
Remarks:	M-507-012

AMH

Manhole



Code: MWL

Description: **Water Level**

Distance (ft): .0 Structural Grade: 0 O&M Grade: 0

Clock Start/From:

Clock To: 1st Value: 2nd Value:

Value Percent:

Continuous Index:

Within 8" of Joint:

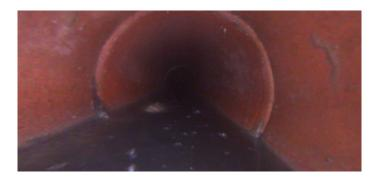
Remarks:

5.000

NO

Code: RFJ

Description: **Roots Fine Joint**



Distance (ft): 15.0 Structural Grade: 0

O&M Grade: 1 Clock Start/From: 8 Clock To: 9

1st Value: 2nd Value: Value Percent: Continuous Index:

Within 8" of Joint:

Remarks:

YES



Code: RFJ

Description: Roots Fine Joint

Distance (ft): 20.6
Structural Grade: 0

O&M Grade: 1

Clock Start/From: 8

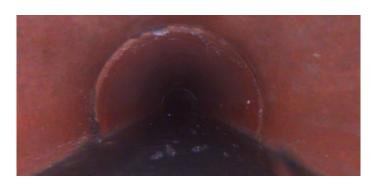
Clock To: 4

1st Value: 2nd Value: Value Percent:

Continuous Index: Within 8" of Joint:

Remarks:

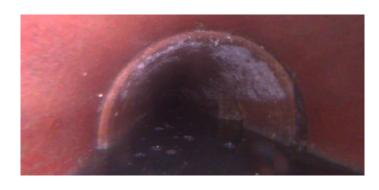
YES



Code: RFJ

Description: Roots Fine Joint

Distance (ft): 23.4 Structural Grade: 0 O&M Grade: 1 Clock Start/From: 8 Clock To: 4 1st Value: 2nd Value: Value Percent: Continuous Index: Within 8" of Joint: YES



Code: RFJ

Description: Roots Fine Joint

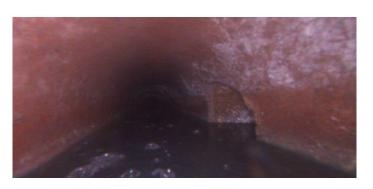
Distance (ft): 26.6
Structural Grade: 0
O&M Grade: 1
Clock Start/From: 12
Clock To: 4
1st Value:

1st Value: 2nd Value: Value Percent: Continuous Index:

Within 8" of Joint:

Remarks:

YES



Code: **TF**

Description: Tap Factory

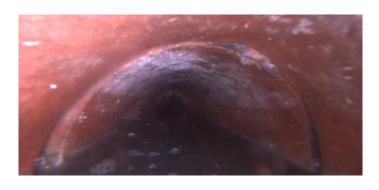
Distance (ft): 27.1
Structural Grade: 0
O&M Grade: 0
Clock Start/From: 3

Clock To:

1st Value: **4.000**

2nd Value: Value Percent: Continuous Index: Within 8" of Joint:

Remarks:



Code: RFJ

Description: Roots Fine Joint

Distance (ft): 29.7
Structural Grade: 0
O&M Grade: 1
Clock Start/From: 8
Clock To: 4
1st Value:

2nd Value: Value Percent: Continuous Index:

Within 8" of Joint:

Remarks:

YES



Code: **TF**

Description: Tap Factory

Distance (ft): 30.1
Structural Grade: 0

O&M Grade: 0

Clock Start/From: 9

Clock To:

1st Value: **4.000**

2nd Value: Value Percent: Continuous Index: Within 8" of Joint:

Remarks:



Code: DAE

Description: Deposits Attached Encrustation

Distance (ft): 32.0
Structural Grade: 0
O&M Grade: 2
Clock Start/From: 8
Clock To: 4

1st Value: 2nd Value:

Value Percent: 10.000

Continuous Index:

Within 8" of Joint:

YES

Remarks:



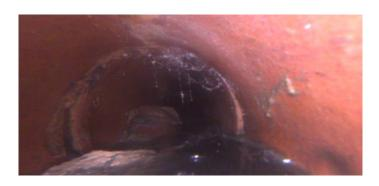
Code: FL

Description: Fracture Longitudinal

Distance (ft): 34.5
Structural Grade: 3
O&M Grade: 0
Clock Start/From: 12

Clock To: 1st Value: 2nd Value: Value Percent: Continuous Index: Within 8" of Joint:

Remarks:



Code: RFJ

Description: **Roots Fine Joint**

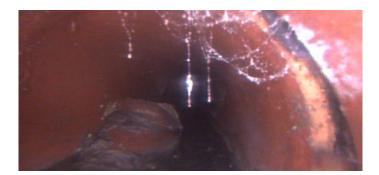
Distance (ft): 35.4 Structural Grade: 0 O&M Grade: 1 Clock Start/From: 8 Clock To: 4

1st Value: 2nd Value: Value Percent: Continuous Index:

Within 8" of Joint:

Remarks:

YES



DSC Code:

Description: **Deposits Settled Compacted**

Distance (ft): 35.9 Structural Grade: 0 O&M Grade: 3 Clock Start/From: 6 9 Clock To: 1st Value:

2nd Value: Value Percent:

Continuous Index:

Within 8" of Joint:

Remarks:

NO

20.000



Code: MSA

Description: Abandoned Survey

Distance (ft): 36.6
Structural Grade: 0

O&M Grade: 0

Clock Start/From:

Clock To: 1st Value: 2nd Value: Value Percent:

Continuous Index:
Within 8" of Joint: NO

Remarks: obstacle