Profile/Photo Observation Report



Date: 10/09/2018 Weather: **PACP 6.0** Coding: Pipe Length (ft): 164.1 Owner: NA Pre Clean: **Not Known** P.O.#: PSR: P-507-036-023 Surveyor: Selasie Honu

Customer: Clean Date: 01/01/1900 Shape: C

Street: Csokasy Ln. Flow Control: Not Controlled

City: Hobart, IN Year Renewed:
Location: Light Highway Tape/Media #:

Purpose: Routine Assessment Dia/Height: 10"
Use: Sanitary Material: VCP

Drain Area: **NA** Lining:

Category: NA

Comment:

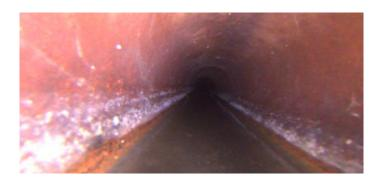
Location Details: Direction of Survey: Upstream

US MH: M-507-023 DS MH: M-507-036 Total Length Surveyed (ft): 136.2

0000 0.00 0.00 O&M Index: O&M Quick: O&M Rating: 0.00 0000 0.00 Structural Quick: Structural Rating: Structural Index: 0.00 0000 0.00 Overall Rating: Overall Index: Overall Quick:

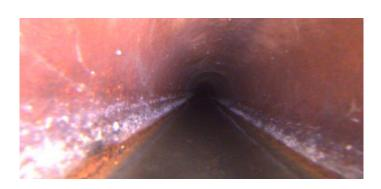
	Position	Code	Observation	Video (sec)	Grade
1(507-)0	36				
	0.	AMH	Manhole	10	NA
ш	\0	MWL	Water Level	21	NA
ш	83.2	TF	Tap Factory	199	NA
ш	136.2	MSA	Abandoned Survey	316	NA
,					

Code:



Description:	Manhole
Distance (ft): Structural Grade:	.0 0
O&M Grade: Clock Start/From:	0
Clock To: 1st Value:	
2nd Value: Value Percent:	
Continuous Index: Within 8" of Joint: Remarks:	NO M-507-036

AMH



Code: MWL

Description: Water Level

Distance (ft): .0
Structural Grade: 0
O&M Grade: 0

Clock Start/From: Clock To:

1st Value: 2nd Value:

Value Percent: 5.000

Continuous Index:

Within 8" of Joint: NO

Remarks:

Code: TF
Description: Tap Factory



Distance (ft): 83.2

Structural Grade: 0

O&M Grade: 0


Clock Start/From: 9

Clock To:

1st Value: **4.000**

2nd Value: Value Percent: Continuous Index: Within 8" of Joint:

Remarks:



Code: MSA

Description: Abandoned Survey

Distance (ft): 136.2
Structural Grade: 0
O&M Grade: 0

Clock Start/From:

Clock To: 1st Value: 2nd Value: Value Percent: Continuous Index:

Within 8" of Joint: NO

Remarks: camera stopped