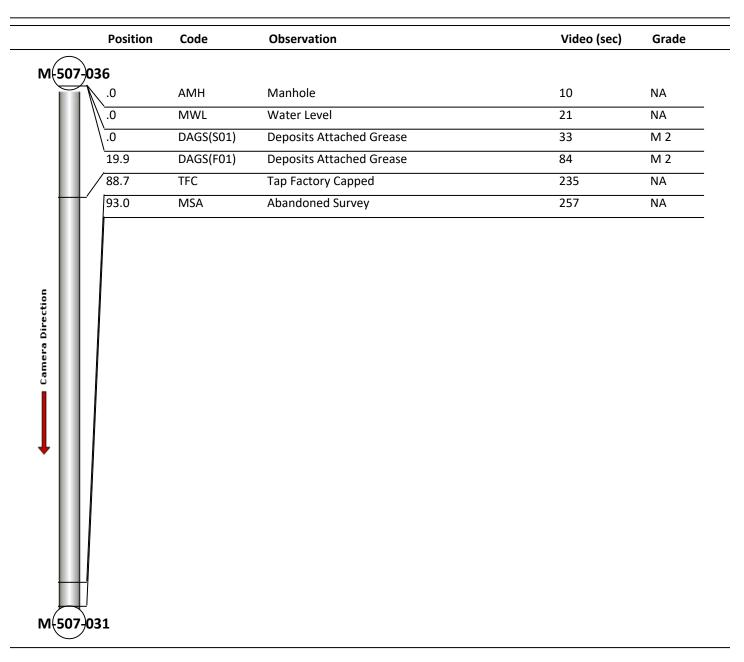

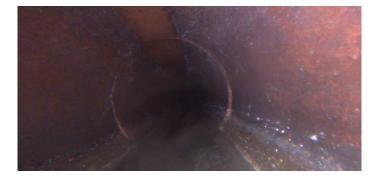
Profile/Ph	oto Observatio	n Report				RedZone
Date:	03/29/2018	Weather:			Coding:	PACP 6.0
Pipe Length (ft)): 167.7	Owner:	NA		Pre Clean:	No Pre-Cleaning
P.O.#:		Surveyor:	Jen Costello		PSR:	P-507-031-036
Customer:		Clean Date:	01/01/1900		Shape:	С
Street:	FOXCROFT STREE	т	Flow Control:		Not Controlled	
City:	Hobart, IN		Year Renewed			
Location:	Yard		Tape/Media #:			
Purpose:	Routine Assessme	ent	Dia/Height:		8"	
Use:	Sanitary		Material:		VCP	
Drain Area:	NA		Lining:			
Category:	NA					
Comment:	P_C at 91 ft debri	s. Flow direction	wrong			
Location Detail	s:		Direction of Su	rvey:	Downstream	
US MH:	M-507-036	DS MH:	M-507-031	Tota	al Length Surveyed (ft)	9 3.0
D&M Index:	2.00	O&M Quick:	24	00	O&M Rating:	8.00
Structural Index:	0.00	Structural Q	uick: 00	00	Structural Rating:	0.00
Overall Index:	2.00	Overall Quic	k: 24	00	Overall Rating:	8.00






Code: Description:	AMH Manhole
Distance (ft):	.0
Structural Grade:	0
O&M Grade:	0
Clock Start/From:	
Clock To:	
1st Value:	
2nd Value:	
Value Percent:	
Continuous Index:	
Within 8" of Joint:	NO
Remarks:	M-507-036



Code: MWL Description: Water Level

Distance (ft):	.0
Structural Grade:	0
O&M Grade:	0
Clock Start/From:	
Clock To:	
1st Value:	
2nd Value:	
Value Percent:	10.000
Continuous Index:	
Within 8" of Joint:	NO
Remarks:	



Code:	DAGS
Description:	Deposits Attached Grease

Distance (ft):	.0
Structural Grade:	0
O&M Grade:	2
Clock Start/From:	8
Clock To:	4
1st Value:	
2nd Value:	
Value Percent:	5.000
Continuous Index:	S01
Within 8" of Joint:	NO
Remarks:	



Code:DAGSDescription:Deposits Attached Grease

Distance (ft):	19.9
Structural Grade:	0
O&M Grade:	2
Clock Start/From:	8
Clock To:	4
1st Value:	
2nd Value:	
Value Percent:	5.000
Continuous Index:	F01
Within 8" of Joint:	NO
Remarks:	

Code:

Description:



Distance (ft):	88.7
Structural Grade:	0
O&M Grade:	0
Clock Start/From:	3
Clock To:	
1st Value:	4.000
2nd Value:	
2nd Value: Value Percent:	
Value Percent:	

TFC

Tap Factory Capped



Code: MSA Description: Abandoned Survey

Distance (ft): 93.0 Structural Grade: 0 O&M Grade: 0 Clock Start/From: Clock To: 1st Value: 2nd Value: Value Percent: Continuous Index: Within 8" of Joint: NO Remarks: DEBRIS L

NO DEBRIS UNDER WATER