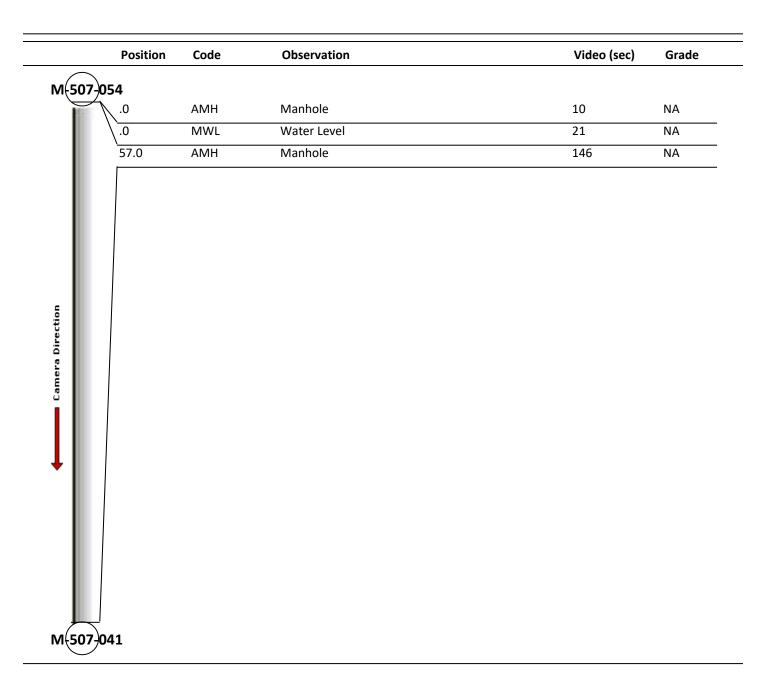
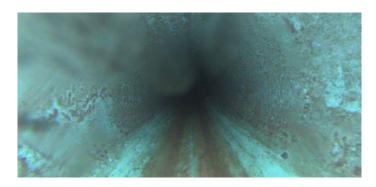
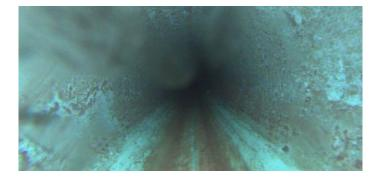
Profile/Ph	oto Observatio	n Report			RedZon		
Date:	04/13/2018	Weather:		Coding:	PACP 6.0		
Pipe Length (ft	:): <b>60.2</b>	Owner:	NA	Pre Clean:	No Pre-Cleaning		
P.O.#:		Surveyor:	Jen Costello	PSR:	P-507-054-041		
Customer:		Clean Date:	01/01/1900	Shape:	С		
Street:	S VIRGINIA ST		Flow Control:	Not Controlle	k		
City:	Hobart, IN		Year Renewed:				
Location:	Yard		Tape/Media #:				
Purpose:	Routine Assessme	ent	Dia/Height:	8"			
Use:	Sanitary		Material:	PVC			
Drain Area:	NA		Lining:				
Category:	NA						
Comment:	Flow direction is r	Flow direction is marked wrong.					
Location Detai	ls:		Direction of Surv	ey: Upstream			
US MH:	M-507-041	DS MH:	M-507-054	Total Length Surveyed (ft	): <b>57.0</b>		
0&M Index:	0.00	O&M Quick:	000	0 O&M Rating:	0.00		
tructural Index:	0.00	Structural Qu	uick: 000		0.00		
Overall Index:	0.00	Overall Quic	k: 000	0 Overall Rating:	0.00		





Code:	АМН
Description:	Manhole
Distance (ft):	.0
Structural Grade:	0
O&M Grade:	0
Clock Start/From:	
Clock To:	
1st Value:	
2nd Value:	
Value Percent:	
Continuous Index:	
Within 8" of Joint:	NO
Remarks:	M-507-054



Code: MWL Description: Water Level

Distance (ft):	.0
Structural Grade:	0
O&M Grade:	0
Clock Start/From:	
Clock To:	
1st Value:	
2nd Value:	
Value Percent:	5.000
Continuous Index:	
Within 8" of Joint:	NO
Remarks:	



Code: Description:	AMH Manhole
Distance (ft):	57.0
Structural Grade:	0
O&M Grade:	0
Clock Start/From:	
Clock To:	
1st Value:	
2nd Value:	
Value Percent:	
Continuous Index:	
Within 8" of Joint:	NO
Remarks:	M-507-041