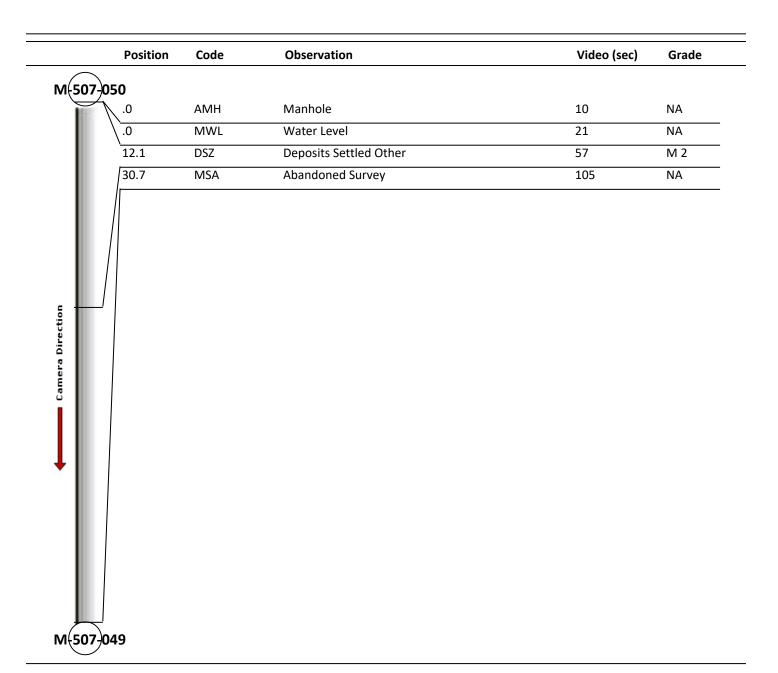

Profile/Photo Observation Report						
Date:	03/26/2018	Weather:			Coding:	PACP 6.0
Pipe Length (ft	:): <b>317.3</b>	Owner:	NA		Pre Clean:	No Pre-Cleaning
P.O.#:		Surveyor:	Byrd Fitzge	erald	PSR:	P-507-049-050
Customer:		Clean Date:	01/01/190	00	Shape:	С
Street:	S VIRGINIA ST	Flow Control:		Not Controlled		
City:	Hobart, IN		Year Renew	ed:		
Location:	Light Highway		Tape/Media	n #:		
Purpose:	<b>Routine Assessment</b>	:	Dia/Height:		8"	
Use:	Sanitary		Material:		PVC	
Drain Area:	NA		Lining:			
Category:	NA					
Comment:	P_C at 29 ft debris					
Location Detai	ls:		Direction of	Survey:	Upstream	
US MH:	M-507-049	DS MH:	M-507-050	٦	Total Length Surveyed (ft)	30.7
0&M Index:	2.00	O&M Quick:		2100	O&M Rating:	2.00
Structural Index	0.00	 Structural Qu	lick:	0000	Structural Rating:	0.00
Overall Index:	2.00	Overall Quick		2100	Overall Rating:	2.00





Code: Description:	AMH Manhole
Distance (ft):	.0
Structural Grade:	0
O&M Grade:	0
Clock Start/From:	
Clock To:	
1st Value:	
2nd Value:	
Value Percent:	
Continuous Index:	
Within 8" of Joint:	NO
Remarks:	M-507-050




Code: MWL Description: Water Level

Distance (ft):	.0
Structural Grade:	0
O&M Grade:	0
Clock Start/From:	
Clock To:	
1st Value:	
2nd Value:	
Value Percent:	5.000
Continuous Index:	
Within 8" of Joint:	NO
Remarks:	



Code:	DSZ
Description:	<b>Deposits Settled Other</b>
Distance (ft):	12.1
Distance (ft):	12.1
Structural Grade:	0
O&M Grade:	2
Clock Start/From:	6
Clock To:	
1st Value:	
2nd Value:	
Value Percent:	5.000
Continuous Index:	
Within 8" of Joint:	NO
Remarks:	tissue



Code:MSADescription:Abandoned Survey

NO stopped/no blockage