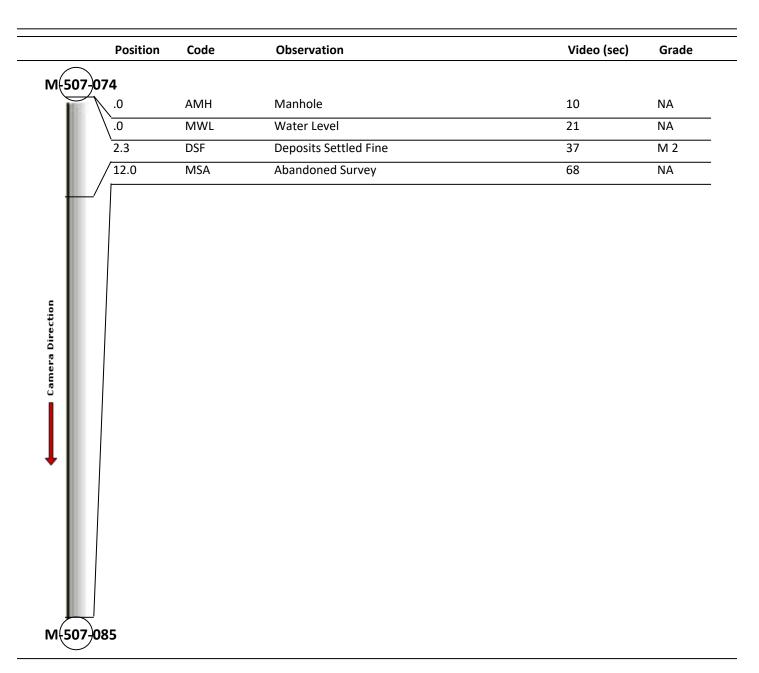
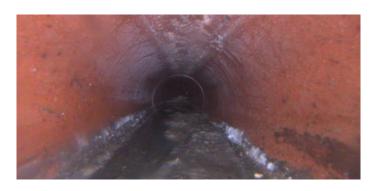
Profile/Ph	oto Observation	Report				RedZon R 0 B 0 T I C S
Date: Pipe Length (ft	04/12/2018): 40.2	Weather: Owner:	NA		Coding: Pre Clean:	PACP 6.0 No Pre-Cleaning
P.O.#:		Surveyor:	Jen Costell		PSR:	P-507-074-085
Customer:		Clean Date:	01/01/190	0	Shape:	C
Street:	S COLORADO ST		Flow Contro	l:	Not Controlled	
City:	Hobart, IN		Year Renew	ed:		
Location:	Yard		Tape/Media	#:		
Purpose:	Routine Assessme	nt	Dia/Height:		12"	
Use:	Sanitary		Material:		VCP	
Drain Area:	NA		Lining:			
Category:	NA					
Comment:						
Location Detai	ls:		Direction of	Survey:	Downstream	
US MH:	M-507-074	DS MH:	M-507-085	Т	Total Length Surveyed (ft)	: 12.0
0&M Index:	2.00	O&M Quick:		2100	O&M Rating:	2.00
tructural Index:	0.00	Structural Qu	uick:	0000	Structural Rating:	0.00
Overall Index:	2.00	Overall Quic	k:	2100	Overall Rating:	2.00





Code: Description:	AMH Manhole
Distance (ft):	.0
Structural Grade:	0
O&M Grade:	0
Clock Start/From:	
Clock To:	
1st Value:	
2nd Value:	
Value Percent:	
Continuous Index:	
Within 8" of Joint:	NO
Remarks:	M-507-074



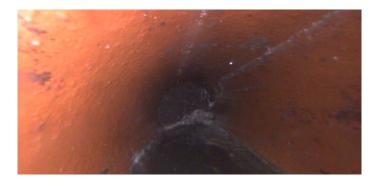
Code: MWL Description: Water Level

Distance (ft):	.0
Structural Grade:	0
O&M Grade:	0
Clock Start/From:	
Clock To:	
1st Value:	
2nd Value:	
Value Percent:	10.000
Continuous Index:	
Within 8" of Joint:	NO
Remarks:	



Code:	DSF	
Description:	Deposits Settled Fir	

Distance (ft):	2.3
Structural Grade:	0
O&M Grade:	2
Clock Start/From:	4
Clock To:	6
1st Value:	
2nd Value:	
Value Percent:	10.000
Continuous Index:	
Within 8" of Joint:	NO
Remarks:	



Code: Description: MSA Abandoned Survey

Distance (ft):	12.0	
Structural Grade:	0	
O&M Grade:	0	
Clock Start/From:		
Clock To:		
1st Value:		
2nd Value:		
Value Percent:		
Continuous Index:		
Within 8" of Joint:	NO	
Remarks:	roots	