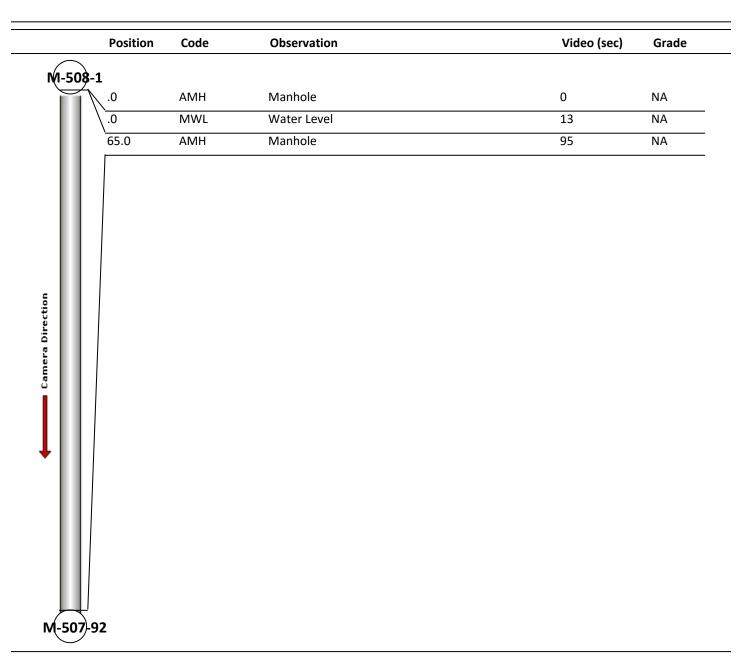


Date:	10/23/2021	Weather:		Coding:	PACP 6.0
Pipe Length (ft):		Owner:	Hobart, IN		Not Known
P.O.#:	985_1	Surveyor:	M. Pielacha	PSR:	P-507-092-001
Customer:	Hobart, IN	Clean Date:		Shape:	С
Street:	14th Street		Flow Control:		
City:	Hobart, IN		Year Renewed:		
Location:	Light Highway		Tape/Media #:	985	
Purpose:	Routine Assessment	t	Dia/Height:	8"	
Use:	Sanitary		Material:	PVC	
Drain Area:			Lining:		
Category:	NA				
Comment:					
Location Detai	ils:		Direction of Survey	: Upstream	
US MH:	M-507-92	DS MH:	M-508-1	Total Length Surveyed (ft):	65.0
D&M Index:	0.00	O&M Quick:	0000	O&M Rating:	0.00
Structural Index	. 0.00	 Structural Qu	ick: 0000	Structural Rating:	0.00
Overall Index:	0.00	Overall Quick		Overall Rating:	0.00





Code: Description:	AMH Manhole
Distance (ft):	.0
Structural Grade:	0
O&M Grade:	0
Clock Start/From:	
Clock To:	
1st Value:	
2nd Value:	
Value Percent:	
Continuous Index:	
Within 8" of Joint:	NO
Remarks:	M-508-1

Thursday, May 4, 2023



Code:	MWL
Description:	Water Level
<b>C</b> (1)	•
Distance (ft):	.0
Structural Grade:	0
O&M Grade:	0
Clock Start/From:	
Clock To:	
1st Value:	
2nd Value:	
Value Percent:	5.000
Continuous Index:	
Within 8" of Joint:	NO
Remarks:	



Code: Description:	AMH Manhole
Distance (ft):	65.0
Structural Grade:	0
O&M Grade:	0
Clock Start/From:	
Clock To:	
1st Value:	
2nd Value:	
Value Percent:	
Continuous Index:	
Within 8" of Joint:	NO
Remarks:	M-507-92