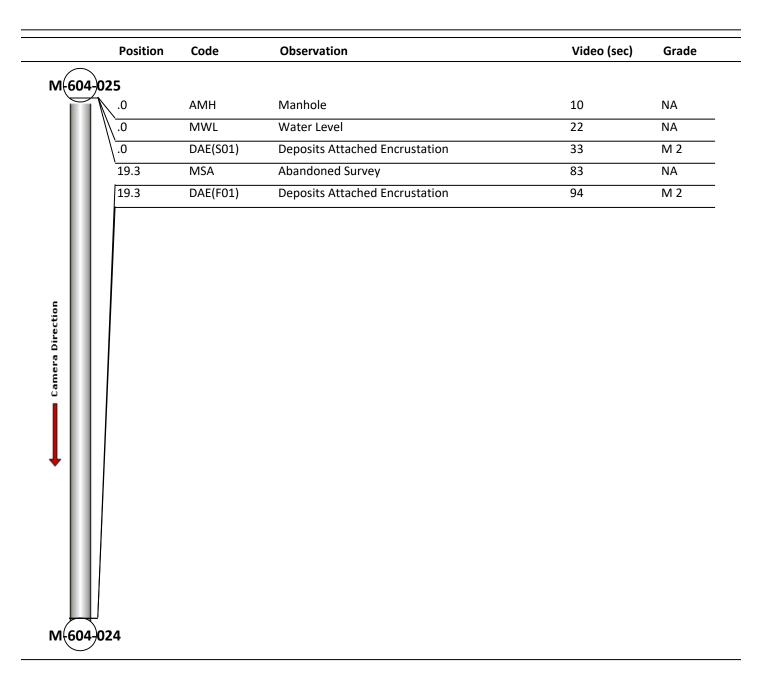
Profile/Ph	noto Observation	Report				RedZon
Date:	04/25/2018	Weather:			Coding:	PACP 6.0
Pipe Length (fi	t): 102.0	Owner:	NA		Pre Clean:	Not Known
P.O.#:		Surveyor:	Jen Costello		PSR:	P-604-025-024
Customer:		Clean Date:	01/01/1900		Shape:	с
Street:	N Lake Park Ave		Flow Control:		Not Controlled	
City:	Hobart, IN		Year Renewed			
Location:	Other		Tape/Media #:			
Purpose:	Not Known		Dia/Height:		12"	
Use:	Sanitary		Material:		VCP	
Drain Area:	NA		Lining:			
Category:	NA					
Comment:						
Location Detai	ils:		Direction of Su	rvey:	Upstream	
US MH:	M-604-024	DS MH:	M-604-025	Total Ler	ngth Surveyed (ft):	19.3
D&M Index:	2.00	O&M Quick:	24	، 00 ⁰	O&M Rating:	8.00
Structural Index	. 0.00	Structural Qu	uick: 00	000	Structural Rating:	0.00
Overall Index:	2.00	Overall Quick			Overall Rating:	8.00





Code: Description:	AMH Manhole
Distance (ft):	.0
Structural Grade:	0
O&M Grade:	0
Clock Start/From:	
Clock To:	
1st Value:	
2nd Value:	
Value Percent:	
Continuous Index:	
Within 8" of Joint:	NO
Remarks:	M-604-025



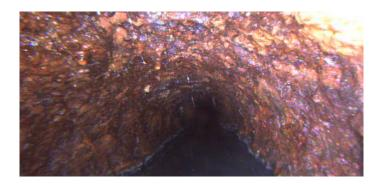
Code: MWL Description: Water Level

Distance (ft):	.0
Structural Grade:	0
O&M Grade:	0
Clock Start/From:	
Clock To:	
1st Value:	
2nd Value:	
Value Percent:	30.000
Continuous Index:	
Within 8" of Joint:	NO
Remarks:	



Code:	DAE
Description:	Deposits Attached Encrustation

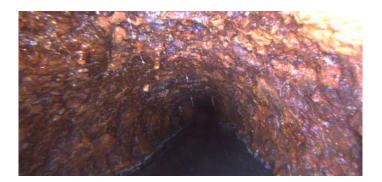
Distance (ft):	.0
Structural Grade:	0
O&M Grade:	2
Clock Start/From:	8
Clock To:	4
1st Value:	
2nd Value:	
Value Percent:	10.000
Continuous Index:	S01
Within 8" of Joint:	NO
Remarks:	



Code: Description:	MSA Abandoned Survey
Distance (ft):	19.3
Structural Grade:	0
O&M Grade:	0
Clock Start/From:	
Clock To:	
1st Value:	
2nd Value:	
Value Percent:	
Continuous Index:	
Within 8" of Joint:	NO
Remarks:	dae

DAE

Deposits Attached Encrustation



Distance (ft):	19.3
Structural Grade:	0
O&M Grade:	2
Clock Start/From:	8
Clock To:	4
1st Value:	
2nd Value:	
Value Percent:	10.000
Continuous Index:	F01
Within 8" of Joint:	NO
Remarks:	

Code:

Description:

Tuesday, December 8, 2020