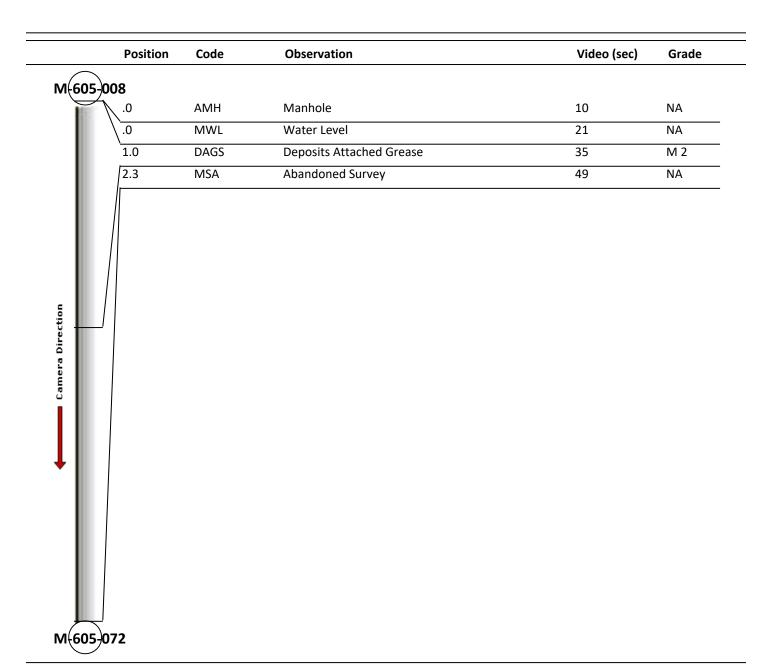


Profile/Ph	noto Observatio	n Report			RedZor
Date:	04/25/2018	Weather:		Coding:	PACP 6.0
Pipe Length (ft	t): <b>212.9</b>	Owner:	NA	Pre Clean:	Not Known
P.O.#:		Surveyor:	Jen Costello	PSR:	P-605-072-008
Customer:		Clean Date	01/01/1900	Shape:	С
Street:	S ASH ST & COUR	T ST	Flow Control:	Not Controlled	
City:	Hobart, IN		Year Renewed:		
Location:	Other		Tape/Media #:		
Purpose:	Not Known		Dia/Height:	12"	
Use:	Sanitary		Material:	VCP	
Drain Area:	NA		Lining:		
Category:	NA				
Comment:	Flow direction wi	rong. Debris at 1	•		
Location Detai	ils:		Direction of Surv	vey: Downstream	
US MH:	M-605-008	DS MH:	M-605-072	Total Length Surveyed (ft)	: <b>2.3</b>
0&M Index:	2.00	O&M Quick	210	00 O&M Rating:	2.00
Structural Index	0.00	Structural Q	uick: 000	00 Structural Rating:	0.00
Overall Index:	2.00	Overall Quic			2.00





Code: Description:	AMH Manhole	
Distance (ft):	.0	
Structural Grade:	0	
O&M Grade:	0	
Clock Start/From:		
Clock To:		
1st Value:		
2nd Value:		
Value Percent:		
Continuous Index:		
Within 8" of Joint:	NO	
Remarks:	M-605-008	




Code: MWL Description: Water Level

Distance (ft):	.0
Structural Grade:	0
O&M Grade:	0
Clock Start/From:	
Clock To:	
1st Value:	
2nd Value:	
Value Percent:	40.000
Continuous Index:	
Within 8" of Joint:	NO
Remarks:	



Code:	DAGS
Description:	Deposits Attached Grease

Distance (ft):	1.0	
Structural Grade:	0	
O&M Grade:	2	
Clock Start/From:	8	
Clock To:	4	
1st Value:		
2nd Value:		
Value Percent:	5.000	
Continuous Index:		
Within 8" of Joint:	NO	
Remarks:		



Code: Description:

MSA Abandoned Survey

Distance (ft):	2.3
Structural Grade:	0
O&M Grade:	0
Clock Start/From:	
Clock To:	
1st Value:	
2nd Value:	
Value Percent:	
Continuous Index:	
Within 8" of Joint:	NO
Remarks:	under water