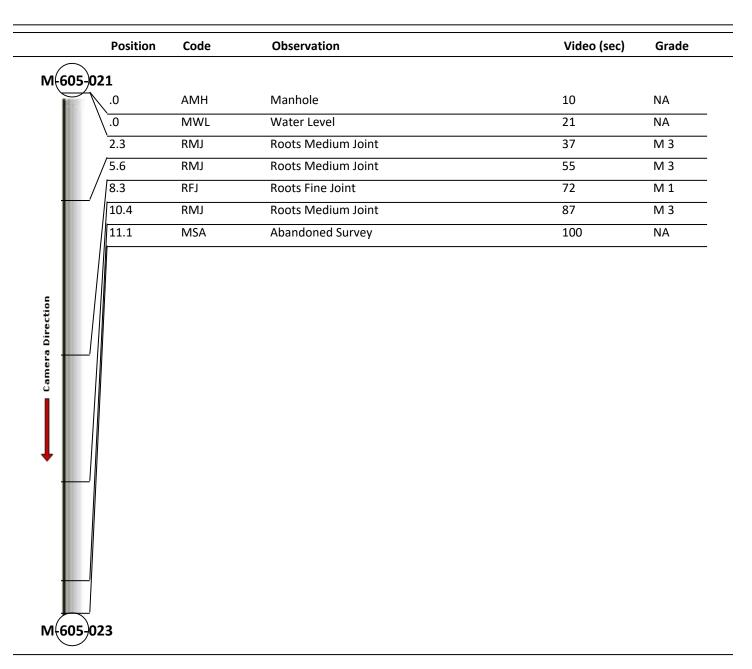
Profile/Pho	oto Observatio	n Report			RedZone
Date:	04/25/2018	Weather:		Coding:	PACP 6.0
Pipe Length (ft)	: 162.6	Owner:	NA	Pre Clean:	Not Known
P.O.#:		Surveyor:	Jen Costello	PSR:	P-605-023-021
Customer:		Clean Date:	01/01/1900	Shape:	с
Street:	W 2ND ST & HEN	RY ST	Flow Control:	Not Controlled	
City:	Hobart, IN		Year Renewed:		
Location:	Other		Tape/Media #:		
Purpose:	Not Known		Dia/Height:	12"	
Use:	Sanitary		Material:	VCP	
Drain Area:	NA		Lining:		
Category:	NA				
Comment:					
Location Details	5:		Direction of Surve	ey: Downstream	
US MH:	M-605-021	DS MH:	M-605-023	Total Length Surveyed (ft):	11.1
0&M Index:	2.50	O&M Quick:	3311	O&M Rating:	10.00
tructural Index:	0.00	Structural Qu	ick: 0000		0.00
Overall Index:	2.50	Overall Quick			10.00






Code: Description:	AMH Manhole
Distance (ft):	.0
Structural Grade:	0
O&M Grade:	0
Clock Start/From:	
Clock To:	
1st Value:	
2nd Value:	
Value Percent:	
Continuous Index:	
Within 8" of Joint:	NO
Remarks:	M-605-021



Code: MWL Description: Water Level

Distance (ft): .0 Structural Grade: 0 O&M Grade: 0 Clock Start/From: Clock To: 1st Value: 2nd Value: Value Percent: 5.000 Continuous Index: Within 8" of Joint: NO Remarks:

Code:



Description:	<b>Roots Medium Joint</b>	
Distance (ft):	2.3	
Structural Grade:	0	
O&M Grade:	3	
Clock Start/From:	8	
Clock To:	4	
1st Value:		
2nd Value:		
Value Percent:	10.000	
Continuous Index:		
Within 8" of Joint:	YES	
Remarks:		

RMJ


Thursday, November 16, 2023



Code: RMJ Description: **Roots Medium Joint** 

Distance (ft):	5.6
Structural Grade:	0
O&M Grade:	3
Clock Start/From:	8
Clock To:	4
1st Value:	
2nd Value:	
Value Percent:	15.000
Continuous Index:	
Within 8" of Joint:	YES
Remarks:	

Code:



Roots Fine Joir
8.3
0
1
3
4
YES

RFJ

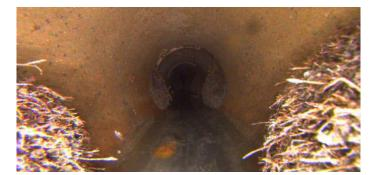
**Roots Fine Joint** 



Code:RMJDescription:Roots Medium Joint

Distance (ft):	10.4
Structural Grade:	0
O&M Grade:	3
Clock Start/From:	7
Clock To:	5
1st Value:	
2nd Value:	
Value Percent:	40.000
Continuous Index:	
Within 8" of Joint:	YES
Remarks:	

Code: Description: MSA Abandoned Survey



Distance (ft):	11.1
Structural Grade:	0
O&M Grade:	0
Clock Start/From:	
Clock To:	
1st Value:	
2nd Value:	
Value Percent:	
Continuous Index:	
Within 8" of Joint:	NO
Remarks:	roots