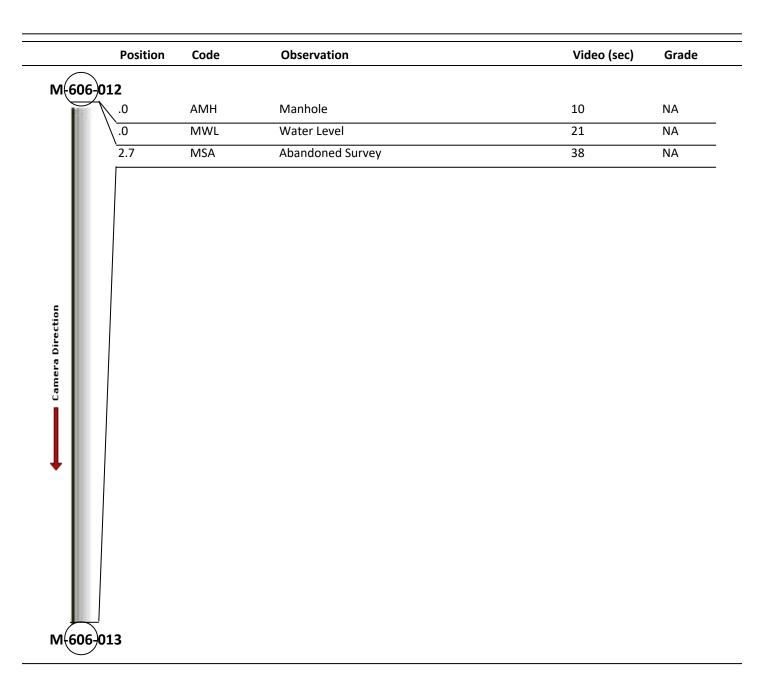
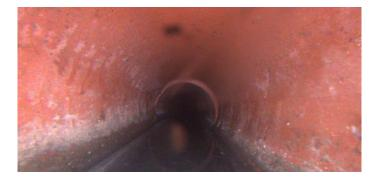
Profile/Ph	oto Observation	Report				RedZone
Date:	04/11/2018	Weather:			Coding:	PACP 6.0
Pipe Length (ft): 71.9	Owner:	NA		Pre Clean:	No Pre-Cleaning
P.O.#:		Surveyor:	Jen Costell	0	PSR:	P-606-013-012
Customer:		Clean Date:	01/01/190	0	Shape:	с
Street:	W 8TH PL		Flow Control:		Not Controlled	
City:	Hobart, IN		Year Renewed:			
Location:	Yard		Tape/Media	#:		
Purpose:	Routine Assessmen	t	Dia/Height:		10"	
Use:	Sanitary		Material:		VCP	
Drain Area:	NA		Lining:			
Category:	NA					
Comment:						
Location Details:			Direction of	Survey:	Downstream	
US MH:	M-606-012	DS MH:	M-606-013	Т	otal Length Surveyed (ft):	2.7
0&M Index:	0.00	O&M Quick:		0000	O&M Rating:	0.00
tructural Index:	0.00	 Structural Qu	uick:	0000	Structural Rating:	0.00
Overall Index:	0.00	Overall Quick	<:	0000	Overall Rating:	0.00





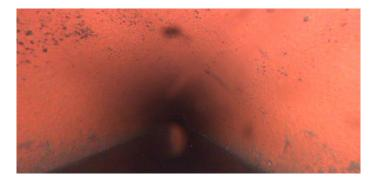
Code: Description:	AMH Manhole		
Distance (ft):	.0		
Structural Grade:	0		
O&M Grade:	0		
Clock Start/From:			
Clock To:			
1st Value:			
2nd Value:			
Value Percent:			
Continuous Index:			
Within 8" of Joint:	NO		
Remarks:	M-606-012		



Code: MWL Description: Water Level

Distance (ft): .0 Structural Grade: 0 O&M Grade: 0 Clock Start/From: Clock To: 1st Value: 2nd Value: Value Percent: 10.000 Continuous Index: Within 8" of Joint: NO Remarks:

Code:



Description:	Abandoned Survey		
Distance (ft):	2.7		
Structural Grade:	0		
O&M Grade:	0		
Clock Start/From:			
Clock To:			
1st Value:			
2nd Value:			
Value Percent:			
Continuous Index:			
Within 8" of Joint:	NO		
Remarks:	debris under water		

MSA

Thursday, November 16, 2023