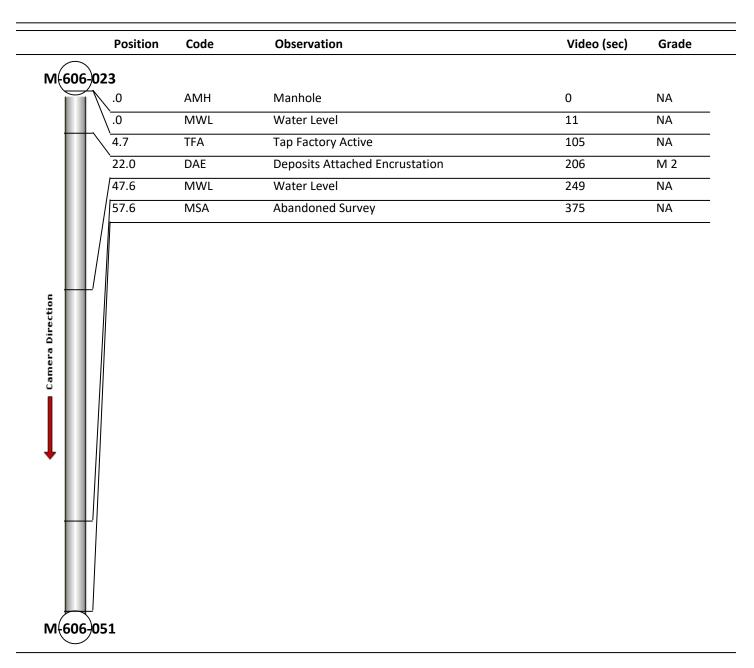

Date:	05/08/2018	Weather:			Coding:	PACP 6.0
Pipe Length (f	t):	Owner:	City of Hoba	art	Pre Clean:	No Pre-Cleaning
P.O.#:	623	Surveyor:	M. Pielacha		PSR:	P-606-051-023
Customer:	City of Hobart	Clean Date:			Shape:	С
Street:	West 8th Street		Flow Control:		Not Controlled	
City:	Hobart, IN		Year Renewe	d:		
Location:	Light Highway		Tape/Media 4	# :	DEP 623	
Purpose:	Routine Assessment	t	Dia/Height:		18"	
Use:	Sanitary		Material:		VCP	
Drain Area:			Lining:			
Category:	NA					
Comment:	5-21-2018					
Location Deta	ils:		Direction of S	urvey:	Upstream	
US MH:	M-606-051	DS MH:	M-606-023		Total Length Surveyed (ft)	57.6
0&M Index:	2.00	O&M Quick:	:	2100	O&M Rating:	2.00
Structural Index	0.00	 Structural Qu	uick:	0000	Structural Rating:	0.00
Overall Index:	2.00	Overall Quicl		2100	Overall Rating:	2.00





Code: Description:	AMH Manhole
Distance (ft):	.0
Structural Grade:	0
O&M Grade:	0
Clock Start/From:	
Clock To:	
1st Value:	
2nd Value:	
Value Percent:	
Continuous Index:	
Within 8" of Joint:	NO
Remarks:	M-606-023


Thursday, May 4, 2023



Code:	MWL
Description:	Water Level
Distance (ft):	.0
	.0
Structural Grade:	0
O&M Grade:	0
Clock Start/From:	
Clock To:	
1st Value:	
2nd Value:	
Value Percent:	15.000
Continuous Index:	
Within 8" of Joint:	NO
Remarks:	



Code: Description:	TFA Tap Factory Active
Distance (ft):	4.7
Structural Grade:	0
O&M Grade:	0
Clock Start/From:	3
Clock To:	
1st Value:	4.000
2nd Value:	
Value Percent:	
Continuous Index:	
Within 8" of Joint:	NO
Remarks:	




Code: Description:	DAE Deposits Attached Encrustation
Distance (ft):	22.0
Structural Grade:	0
O&M Grade:	2
Clock Start/From:	3
Clock To:	11
1st Value:	
2nd Value:	
Value Percent:	5.000
Continuous Index:	
Within 8" of Joint:	YES



Code: Description:	MWL Water Level	
Distance (ft):	47.6	
Structural Grade:	0	
O&M Grade:	0	
Clock Start/From:		
Clock To:		
1st Value:		
2nd Value:		
Value Percent:	40.000	
Continuous Index:		
Within 8" of Joint:	NO	
Remarks:		

Remarks:



Code: Description:	MSA Abandoned Survey
Distance (ft):	57.6
Structural Grade:	0
O&M Grade:	0
Clock Start/From:	
Clock To:	
1st Value:	
2nd Value:	
Value Percent:	
Continuous Index:	
Within 8" of Joint:	NO
Remarks:	Asset stops