Profile/Photo Observation Report



Date: **04/03/2018** Weather: Coding: **PACP 6.0**

Pipe Length (ft): 384.4 Owner: NA Pre Clean: No Pre-Cleaning P.O.#: Surveyor: Jen Costello PSR: P-607-080-079

Customer: Clean Date: 01/01/1900 Shape: C

Street: FOXCROFT STREET Flow Control: Not Controlled

City: Hobart, IN Year Renewed:
Location: Yard Tape/Media #:

Purpose: Routine Assessment Dia/Height: 8"
Use: Sanitary Material: PVC

Drain Area: NA Lining:

Category: NA


Comment:

Location Details: Direction of Survey: Downstream

US MH: M-607-080 DS MH: M-607-079 Total Length Surveyed (ft): 351.8

1.00 1100 1.00 O&M Index: O&M Quick: O&M Rating: 0.00 0000 0.00 Structural Quick: Structural Rating: Structural Index: 1.00 1100 1.00 Overall Index: Overall Quick: Overall Rating:

.0 AMH Manhole .0 MWL Water Level 19.7 MWL Water Level 42.9 MWL Water Level 71.8 TF Tap Factory 86.9 RFJ Roots Fine Jo 96.9 MWL Water Level 137.9 TF Tap Factory 313.7 TF Tap Factory 313.7 TF Tap Factory 313.7 TF Tap Factory 351.8 MSA Abandoned	Pel 72 NA Pel 130 NA Pel 201 NA Pel 248 NA Pel 248 NA Pel 261 M 1 Pel 292 NA Pel 292 NA Pel 292 NA Pel 292 NA Pel 388 NA
.0 AMH Manhole .0 MWL Water Level 19.7 MWL Water Level 42.9 MWL Water Level 71.8 TF Tap Factory 86.9 TF Tap Factory 86.9 RFJ Roots Fine Jo 96.9 MWL Water Level 137.9 TF Tap Factory 313.7 TF Tap Factory 337.1 TF Tap Factory	21 NA 21 NA 21 NA 21 NA 21 NA 21 NA 22 NA 2201 NA 248 NA 248 NA 248 NA 248 NA 248 NA 2501 M 1 261 M 1 292 NA 261 NA
19.7 MWL Water Level 42.9 MWL Water Level 71.8 TF Tap Factory 86.9 TF Tap Factory 86.9 RFJ Roots Fine Jo 96.9 MWL Water Level 137.9 TF Tap Factory 313.7 TF Tap Factory 337.1 TF Tap Factory	Pel 72 NA Pel 130 NA Pel 201 NA Pel 248 NA Pel 248 NA Pel 261 M 1 Pel 292 NA Pel 292 NA Pel 292 NA Pel 292 NA Pel 388 NA
42.9 MWL Water Level 71.8 TF Tap Factory 86.9 TF Tap Factory 86.9 RFJ Roots Fine Jo 96.9 MWL Water Level 137.9 TF Tap Factory 313.7 TF Tap Factory 337.1 TF Tap Factory	130 NA 201 NA 201 NA 248 NA Joint 261 M 1 292 NA 248 NA 251 NA 261 NA 275 NA
71.8 TF Tap Factory 86.9 TF Tap Factory 86.9 RFJ Roots Fine Jo 96.9 MWL Water Level 137.9 TF Tap Factory 313.7 TF Tap Factory 337.1 TF Tap Factory	201 NA 248 NA 248 NA Joint 261 M 1 292 NA 292 NA 755 NA 7 NA
86.9 TF Tap Factory 86.9 RFJ Roots Fine Journal of Tap Factory 96.9 MWL Water Level 137.9 TF Tap Factory 313.7 TF Tap Factory 337.1 TF Tap Factory	248 NA Joint 261 M 1 El 292 NA (388 NA (755 NA (817 NA
86.9 RFJ Roots Fine Journal of Street	Joint 261 M 1 292 NA (388 NA (755 NA (817 NA
96.9 MWL Water Level 137.9 TF Tap Factory 313.7 TF Tap Factory 337.1 TF Tap Factory	292 NA 7 388 NA 7 755 NA 7 817 NA
137.9 TF Tap Factory 313.7 TF Tap Factory 337.1 TF Tap Factory	7 388 NA 7 755 NA 7 817 NA
313.7 TF Tap Factory 337.1 TF Tap Factory	755 NA 817 NA
337.1 TF Tap Factory	, 817 NA
351.8 MSA Abandoned	Survey 860 NA



Code: AMH
Description: Manhole

Distance (ft): .0 Structural Grade: 0 O&M Grade: 0 Clock Start/From: Clock To: 1st Value: 2nd Value: Value Percent: Continuous Index: Within 8" of Joint: NO Remarks: M-607-080



Code: MWL

Description: **Water Level**

Distance (ft): .0 Structural Grade: 0 O&M Grade: 0

Clock Start/From:

Clock To: 1st Value: 2nd Value:

Value Percent: 10.000

Continuous Index:

Within 8" of Joint: NO

Remarks:

Description:

Water Level

Code: MWL



Distance (ft): 19.7

Structural Grade: 0 O&M Grade: 0


Clock Start/From: Clock To: 1st Value:

2nd Value:

Value Percent: 40.000

Continuous Index:

Within 8" of Joint: NO



Code: MWL
Description: Water Level

Distance (ft): 42.9
Structural Grade: 0

O&M Grade: 0

Clock Start/From:

Clock To: 1st Value: 2nd Value:

Value Percent: 5.000

Continuous Index:

Within 8" of Joint:

Remarks:

NO



Code: **TF**

Description: Tap Factory

Distance (ft): 71.8
Structural Grade: 0

O&M Grade: 0


Clock Start/From: 12

Clock To:

1st Value: **4.000**

2nd Value: Value Percent: Continuous Index: Within 8" of Joint:

.....



Code: **TF**

Description: Tap Factory


Distance (ft): 86.9
Structural Grade: 0
O&M Grade: 0
Clock Start/From: 12

Clock To:

1st Value: **4.000**

2nd Value: Value Percent: Continuous Index: Within 8" of Joint:

Remarks:



Code: RFJ

Description: Roots Fine Joint

Distance (ft): 86.9
Structural Grade: 0
O&M Grade: 1
Clock Start/From: 12
Clock To:

1st Value: 2nd Value: Value Percent: Continuous Index: Within 8" of Joint:

YES



Code: MWL
Description: Water Level

Distance (ft): 96.9
Structural Grade: 0

O&M Grade: 0

Clock Start/From:

Clock To: 1st Value: 2nd Value:

Value Percent: 20.000

Continuous Index:

Within 8" of Joint:

Remarks:

NO



Code: **TF**

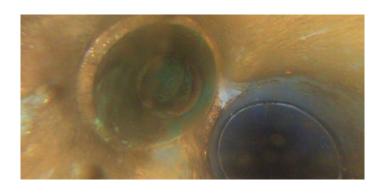
Description: Tap Factory

Distance (ft): 137.9
Structural Grade: 0
O&M Grade: 0
Clock Start/From: 12

Clock To:

1st Value: **4.000**

2nd Value: Value Percent: Continuous Index: Within 8" of Joint:



Code: **TF**

Description: Tap Factory

Distance (ft): 313.7
Structural Grade: 0
O&M Grade: 0
Clock Start/From: 2

Clock To:

1st Value: **4.000**

2nd Value: Value Percent: Continuous Index: Within 8" of Joint:

Remarks:



Code: **TF**


Description: Tap Factory

Distance (ft): 337.1
Structural Grade: 0
O&M Grade: 0
Clock Start/From: 11

Clock To:

1st Value: **4.000**

2nd Value: Value Percent: Continuous Index: Within 8" of Joint:



Code: MSA

Description: Abandoned Survey

Distance (ft): 351.8
Structural Grade: 0

O&M Grade: 0

Clock Start/From:

Clock To: 1st Value: 2nd Value: Value Percent: Continuous Index:

Within 8" of Joint:

Remarks: unknown

NO