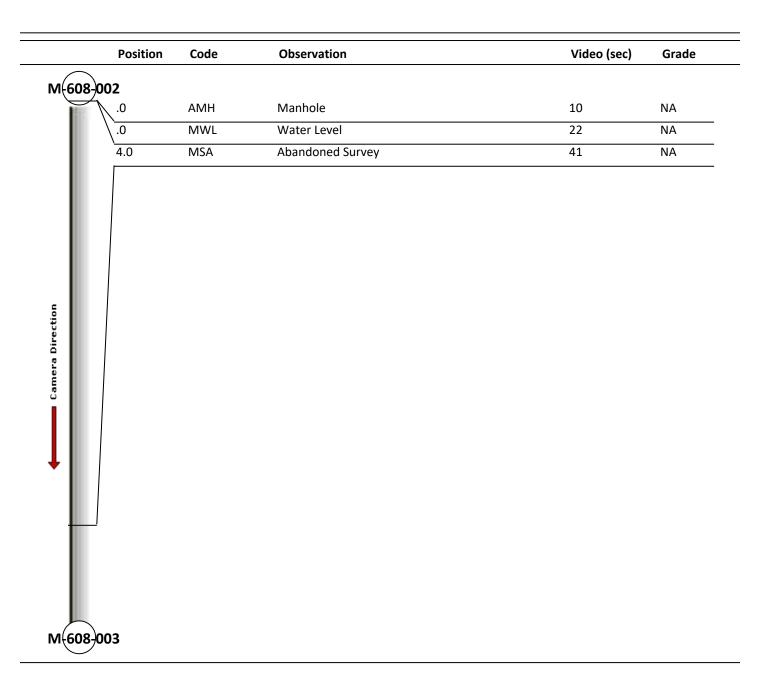

Profile/Photo Observation Report						
Date:	03/30/2018	Weather:			Coding:	PACP 6.0
Pipe Length (ft	t): 399.6	Owner:	NA		Pre Clean:	No Pre-Cleaning
P.O.#:		Surveyor:	Jen Costel	lo	PSR:	P-608-002-003
Customer:		Clean Date:	01/01/190	00	Shape:	С
Street:	S WISCONSIN ST		Flow Contro	Flow Control:		
City:	Hobart, IN		Year Renew	ed:		
Location:	Yard		Tape/Media	a #:		
Purpose:	Routine Assessmer	nt	Dia/Height:		12"	
Use:	Sanitary		Material:		PVC	
Drain Area:	NA		Lining:			
Category:	NA					
Comment:	MH_F at 5 ft false					
Location Details:			Direction of	Survey:	Upstream	
US MH:	M-608-003	DS MH:	M-608-002	To	otal Length Surveyed (ft):	4.9
0&M Index:	0.00	O&M Quick:		0000	O&M Rating:	0.00
itructural Index	. 0.00	 Structural Q	uick:	0000	Structural Rating:	0.00
Overall Index:	0.00	Overall Quic		0000	Overall Rating:	0.00



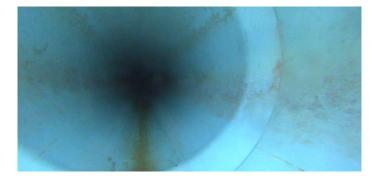


Code: Description:	AMH Manhole
Distance (ft):	.0
Structural Grade:	0
O&M Grade:	0
Clock Start/From:	
Clock To:	
1st Value:	
2nd Value:	
Value Percent:	
Continuous Index:	
Within 8" of Joint:	NO
Remarks:	M-608-002



Code: MWL Description: Water Level

Distance (ft): .0 Structural Grade: 0 O&M Grade: 0 Clock Start/From: Clock To: 1st Value: 2nd Value: Value Percent: 5.000 Continuous Index: Within 8" of Joint: NO Remarks:



Code:	MSA
Description:	Abandoned Survey

Distance (ft):	4.0
Structural Grade:	0
O&M Grade:	0
Clock Start/From:	
Clock To:	
1st Value:	
2nd Value:	
Value Percent:	
Continuous Index:	
Within 8" of Joint:	NO
Remarks:	unknown