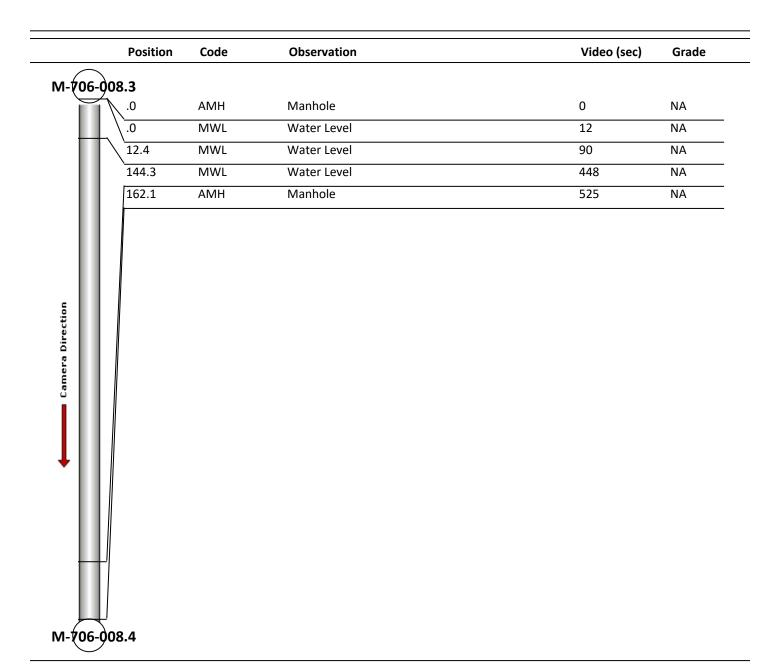
Date:	05/07/2018	Weather:		Coding:	PACP 6.0
Pipe Length (f	t):	Owner:	City of Hobart	Pre Clean:	No Pre-Cleaning
P.O.#:	611	Surveyor:	M. Pielacha	PSR:	P-706-008.4-008.3
Customer:	City of Hobart	Clean Date:		Shape:	С
Street:	9th Street		Flow Control:	Not Controlled	
City:	Hobart, IN		Year Renewed:		
Location:	Light Highway		Tape/Media #:	DEP 611	
Purpose:	Routine Assessment		Dia/Height:	6"	
Use:	Sanitary		Material:	VCP	
Drain Area:			Lining:		
Category:	NA				
Comment:	5-21-2018				
Location Deta	ils:		Direction of Survey	: Downstream	
US MH:	M-706-008.3	DS MH:	M-706-008.4	Total Length Surveyed (ft)	: 162.1
0&M Index:	0.00	O&M Quick:	0000	O&M Rating:	0.00
tructural Index		 Structural Qu	uick: 0000	Structural Rating:	0.00
Overall Index:	0.00	Overall Quick		Overall Rating:	0.00





Code: Description:	AMH Manhole
Distance (ft):	.0
Structural Grade:	0
O&M Grade:	0
Clock Start/From:	
Clock To:	
1st Value:	
2nd Value:	
Value Percent:	
Continuous Index:	
Within 8" of Joint:	NO
Remarks:	M-706-008.4

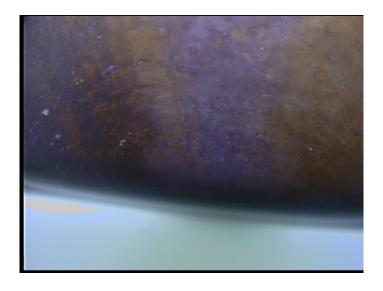
Thursday, May 4, 2023




Code:	MWL
Description:	Water Level
Distance (ft):	.0
Structural Grade:	0
O&M Grade:	0
Clock Start/From:	
Clock To:	
1st Value:	
2nd Value:	
Value Percent:	30.000
Continuous Index:	
Within 8" of Joint:	NO
Remarks:	



Code: Description:	MWL Water Level
Distance (ft):	12.4
Structural Grade:	0
O&M Grade:	0
Clock Start/From:	
Clock To:	
1st Value:	
2nd Value:	
Value Percent:	10.000
Continuous Index:	
Within 8" of Joint:	NO
Remarks:	



Code:	MWL
Description:	Water Level
Distance (ft):	144.3
Structural Grade:	0
O&M Grade:	0
Clock Start/From:	
Clock To:	
1st Value:	
2nd Value:	
Value Percent:	45.000
Continuous Index:	
Within 8" of Joint:	NO
Remarks:	



AMH Manhole
162.1
0
0
NO
M-706-008.3