Profile/Photo Observation Report



Date: 04/15/2018 Weather: Coding: PACP 6.0

Pipe Length (ft): 193.4 Owner: NA Pre Clean: Not Known

P.O.#: Surveyor: **Mark Ruby** PSR: **P-706-013.5-013.4**

Customer: Clean Date: 01/01/1900 Shape: C

Street: WATER ST Flow Control: Not Controlled

City: Hobart, IN Year Renewed: Location: Light Highway Tape/Media #:

Purpose: Maintenance Related Dia/Height: 10"
Use: Sanitary Material: PVC

Drain Area: NA Lining: Cured in Place

Category: NA

Comment: Reverse setup.blk silt at 133'.


Location Details: Direction of Survey: **Upstream**

US MH: M-706-013.4 DS MH: M-706-013.5 Total Length Surveyed (ft): 134.4

0.00 0000 0.00 O&M Index: O&M Quick: O&M Rating: 0.00 0000 0.00 Structural Rating: Structural Index: Structural Quick: 0.00 0000 0.00 Overall Index: Overall Quick: Overall Rating:

| 0 AMH Manhole 10 NA 0 MWL Water Level 22 NA 27.2 TF Tap Factory 88 NA 31.0 TF Tap Factory 109 NA 58.4 TF Tap Factory 178 NA 106.0 TF Tap Factory 286 NA 114.5 TF Tap Factory 315 NA 134.4 MSA Abandoned Survey 369 NA | Position | Code | Observation | Video (sec) | Grade |
|---|-----------|------|------------------|-------------|-------|
| .0 AMH Manhole 10 NA .0 MWL Water Level 22 NA 27.2 TF Tap Factory 88 NA 31.0 TF Tap Factory 109 NA 58.4 TF Tap Factory 178 NA 106.0 TF Tap Factory 286 NA 114.5 TF Tap Factory 315 NA 134.4 MSA Abandoned Survey 369 NA | 706-013.5 | | | | |
| 27.2 TF Tap Factory 88 NA 31.0 TF Tap Factory 109 NA 58.4 TF Tap Factory 178 NA 106.0 TF Tap Factory 286 NA 114.5 TF Tap Factory 315 NA 134.4 MSA Abandoned Survey 369 NA | <u></u> | AMH | Manhole | 10 | NA |
| 31.0 TF Tap Factory 109 NA 58.4 TF Tap Factory 178 NA 106.0 TF Tap Factory 286 NA 114.5 TF Tap Factory 315 NA 134.4 MSA Abandoned Survey 369 NA | 0. | MWL | Water Level | 22 | NA |
| 178 | 27.2 | TF | Tap Factory | 88 | NA |
| 106.0 TF Tap Factory 286 NA 114.5 TF Tap Factory 315 NA 134.4 MSA Abandoned Survey 369 NA | /31.0 | TF | Tap Factory | 109 | NA |
| 114.5 TF Tap Factory 315 NA 134.4 MSA Abandoned Survey 369 NA | // 58.4 | TF | Tap Factory | 178 | NA |
| | 106.0 | TF | Tap Factory | 286 | NA |
| 134.4 MSA Abandoned Survey 369 NA | 114.5 | TF | Tap Factory | 315 | NA |
| | 134.4 | MSA | Abandoned Survey | 369 | NA |
| | | | | | |

Code:



| Description: | Manhole |
|---------------------|-------------|
| Distance (ft): | .0 |
| Structural Grade: | 0 |
| O&M Grade: | 0 |
| Clock Start/From: | |
| Clock To: | |
| 1st Value: | |
| 2nd Value: | |
| Value Percent: | |
| Continuous Index: | |
| Within 8" of Joint: | NO |
| Remarks: | M-706-013.5 |

AMH



Code: MWL

Description: **Water Level**

Distance (ft): .0 Structural Grade: 0 O&M Grade: 0 Clock Start/From:

Clock To: 1st Value: 2nd Value:

Value Percent:

Continuous Index:

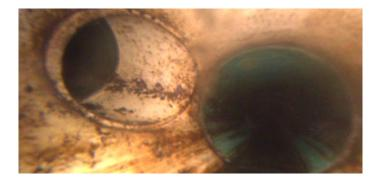
Within 8" of Joint:

Remarks:

10.000

NO

Code: TF Description: **Tap Factory**



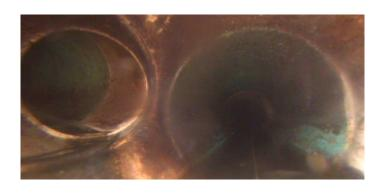
Distance (ft): 27.2 Structural Grade: 0 O&M Grade: 0 Clock Start/From: 9

Clock To:

Remarks:

1st Value: 4.000

2nd Value: Value Percent: Continuous Index: Within 8" of Joint:



Code: **TF**

Description: Tap Factory

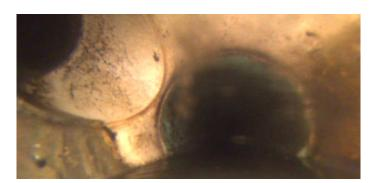
Distance (ft): 31.0
Structural Grade: 0
O&M Grade: 0
Clock Start/From: 3

Clock To:

1st Value: **4.000**

2nd Value: Value Percent: Continuous Index: Within 8" of Joint:

Remarks:



Code: **TF**

Description: Tap Factory

Distance (ft): 58.4
Structural Grade: 0

O&M Grade: 0


Clock Start/From: 10

Clock To:

1st Value: **4.000**

2nd Value: Value Percent: Continuous Index: Within 8" of Joint:

Remarks:



Code: **TF**

Description: Tap Factory


Distance (ft): 106.0
Structural Grade: 0
O&M Grade: 0
Clock Start/From: 8

Clock To:

1st Value: **4.000**

2nd Value: Value Percent: Continuous Index: Within 8" of Joint:

Remarks: Photo taken from rear camera.



Code: TF

Description: Tap Factory


Distance (ft): 114.5
Structural Grade: 0
O&M Grade: 0
Clock Start/From: 4

Clock To:

1st Value: **4.000**

2nd Value: Value Percent: Continuous Index: Within 8" of Joint:

Remarks:



Code: MSA

Description: Abandoned Survey

Distance (ft): 134.4
Structural Grade: 0
O&M Grade: 0

Clock Start/From:

Clock To:
1st Value:
2nd Value:
Value Percent:
Continuous Index:

Within 8" of Joint:

Remarks: No blockage

NO