## **Profile/Photo Observation Report**

**LINCOLN ST** 

Street:



**Not Controlled** 

Date: 03/29/2018 Weather: Coding: PACP 6.0

Pipe Length (ft): 340.2 Owner: NA Pre Clean: Not Known

P.O.#: Surveyor: Jen Costello PSR: P-708-003-004

Flow Control:

Customer: Clean Date: 01/01/1900 Shape: C

City: Hobart, IN Year Renewed:
Location: Light Highway Tape/Media #:

Purpose: Maintenance Related Dia/Height: 8"
Use: Sanitary Material: PVC

Drain Area: **NA** Lining:

Category: NA
Comment: Flow direction wrong. Unknown reason for stop.

Location Details: Direction of Survey: **Downstream** 

US MH: M-708-004 DS MH: M-708-003 Total Length Surveyed (ft): 202.7

0000 0.00 0.00 O&M Index: O&M Quick: O&M Rating: 0.00 0000 0.00 Structural Quick: Structural Rating: Structural Index: 0.00 0000 0.00 Overall Index: Overall Quick: Overall Rating:

.0 .0 .0 .19.6 26.2 102		Manhole Water Level	10	NA
.0 .0 19.6 26.2 102	MWL MWL	Water Level		NA
19.6 26.2 102.	MWL		21	
26.2 102.			21	NA
102.		Water Level	72	NA
	TF	Tap Factory	97	NA
133.	5 TF	Tap Factory	261	NA
	8 TF	Tap Factory	338	NA
200.	3 TF	Tap Factory	484	NA
202.	7 MSA	Abandoned Survey	501	NA

Code:



Description:	Manhole		
Distance (ft): Structural Grade:	.0 0		
O&M Grade: Clock Start/From:	0		
Clock To: 1st Value:			
2nd Value: Value Percent:			
Continuous Index: Within 8" of Joint: Remarks:	NO M-708-004		

AMH



Code: MWL

Description: Water Level

Distance (ft): .0
Structural Grade: 0
O&M Grade: 0
Clock Start/From:

Clock Start/From

1st Value: 2nd Value:

Value Percent: 5.0

Continuous Index:

Within 8" of Joint:

Remarks:

5.000

NO



Code: MWL

Description: Water Level

Distance (ft): 19.6
Structural Grade: 0

O&M Grade: 0

Clock Start/From:

Clock To: 1st Value: 2nd Value:

Value Percent: 20.000

Continuous Index:

Within 8" of Joint: NO

Remarks:



Code: **TF** 

Description: Tap Factory


Distance (ft): 26.2
Structural Grade: 0
O&M Grade: 0
Clock Start/From: 10

Clock To:

1st Value: **4.000** 

2nd Value: Value Percent: Continuous Index: Within 8" of Joint:

Remarks:



Code: **TF** 

Description: Tap Factory

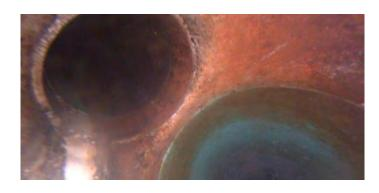
Distance (ft): 102.5
Structural Grade: 0
O&M Grade: 0
Clock Start/From: 2

Clock To:

1st Value: **4.000** 

2nd Value: Value Percent: Continuous Index: Within 8" of Joint:

Remarks:



Code: **TF** 

Description: Tap Factory

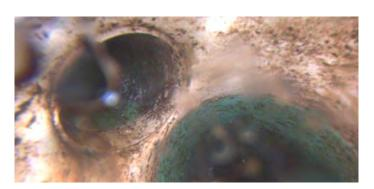
Distance (ft): 133.8
Structural Grade: 0
O&M Grade: 0
Clock Start/From: 2

Clock To:

1st Value: **4.000** 

2nd Value: Value Percent: Continuous Index: Within 8" of Joint:

Remarks:



Code: **TF** 

Description: Tap Factory


Distance (ft): 200.3
Structural Grade: 0
O&M Grade: 0
Clock Start/From: 10

Clock To:

1st Value: **4.000** 

2nd Value: Value Percent: Continuous Index: Within 8" of Joint:

Remarks:



Code: MSA

Description: Abandoned Survey

Distance (ft): 202.7
Structural Grade: 0
O&M Grade: 0

Clock Start/From:

Clock To: 1st Value: 2nd Value: Value Percent: Continuous Index:

Within 8" of Joint: NO

Remarks: UNKNOWN