## **Profile/Photo Observation Report**



Date: 03/31/2018 Weather: **PACP 6.0** Coding: Pipe Length (ft): 100.0 Owner: NA Pre Clean: **Not Known** P.O.#: Jen Costello PSR: P-708-141-140 Surveyor:

Customer: Clean Date: 01/01/1900 Shape: C

Street: Lake Flow Control: Not Controlled

City: Hobart, IN Year Renewed: Location: Light Highway Tape/Media #:

Purpose: Maintenance Related Dia/Height: 8"
Use: Sanitary Material: PVC

Drain Area: NA Lining: Cured in Place

Category: NA

Comment: Flow direction wrong. Redeployment.

Location Details: Direction of Survey: Upstream

US MH: M-708-140 DS MH: M-708-141 Total Length Surveyed (ft): 18.6

 O&M Index:
 2.00
 O&M Quick:
 2100
 O&M Rating:
 2.00

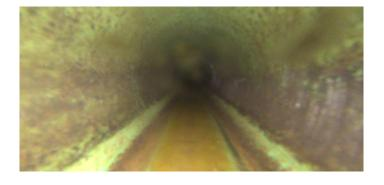
 Structural Index:
 0.00
 Structural Quick:
 0000
 Structural Rating:
 0.00

 Overall Index:
 2.00
 Overall Quick:
 2100
 Overall Rating:
 2.00

Overall Index: 2.00 Overall Quick: 2100 Overall Rating:

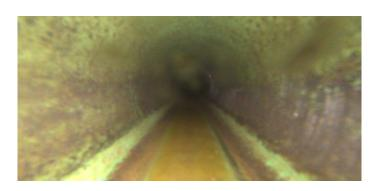
| Po      | sition | Code | Observation              | Video (sec) | Grade |
|---------|--------|------|--------------------------|-------------|-------|
| 708-141 |        |      |                          |             |       |
| 0.      |        | AMH  | Manhole                  | 10          | NA    |
| 0.      |        | MWL  | Water Level              | 21          | NA    |
| 16.     | 0      | DAGS | Deposits Attached Grease | 64          | M 2   |
| 17.     | 4      | TFA  | Tap Factory Active       | 79          | NA    |
| 18.     | 6      | MSA  | Abandoned Survey         | 94          | NA    |
| Ш       |        |      |                          |             |       |

Code:



| Description:        | Manhole   |
|---------------------|-----------|
|                     |           |
| Distance (ft):      | .0        |
| Structural Grade:   | 0         |
| O&M Grade:          | 0         |
| Clock Start/From:   |           |
| Clock To:           |           |
| 1st Value:          |           |
| 2nd Value:          |           |
| Value Percent:      |           |
| Continuous Index:   |           |
| Within 8" of Joint: | NO        |
| Remarks:            | M-708-141 |
|                     |           |

AMH



Code: MWL

Description: Water Level

Distance (ft): .0
Structural Grade: 0
O&M Grade: 0
Clock Start/From:

Clock To: 1st Value:

2nd Value:

Value Percent:

Continuous Index:

Within 8" of Joint:

Remarks:

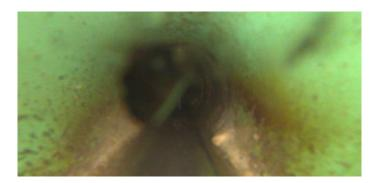
5.000

NO

Code: DAGS

Description: Deposits Attached Grease

5



Distance (ft): **16.0**Structural Grade: **0** 

O&M Grade: 2
Clock Start/From: 7

1st Value: 2nd Value:

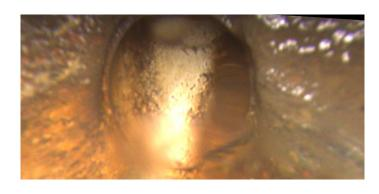
Clock To:

Value Percent: 5.000

Continuous Index:

Within 8" of Joint: NO

Remarks:



Code: TFA

Description: Tap Factory Active

4.000

Distance (ft): 17.4
Structural Grade: 0
O&M Grade: 0
Clock Start/From: 12

Clock To:

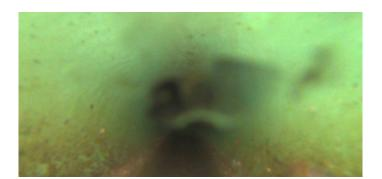
1st Value:

2nd Value: Value Percent: Continuous Index: Within 8" of Joint:

Remarks:

Code: MSA

Description: Abandoned Survey



Distance (ft): 18.6
Structural Grade: 0

O&M Grade: **0** Clock Start/From:

Clock To: 1st Value: 2nd Value: Value Percent: Continuous Index:

Within 8" of Joint: NO

Remarks: unknown